Quitclaim Deed From **Basic Management Inc.** to the **City of Henderson** From **First American Title** January 2, 2024

179-07-299-00

APN: See attached list

WHEN RECORDED MAIL AND SEND TAX STATEMENTS TO: City of Henderson Public Works – Survey/Right-of-Way 240 Water Street P.O. Box 95050, MSC 131 Henderson, NV 89009-5050 Inst #: 20240206-0001499 Fees: \$0.00 RPTT: \$0.00 Ex #: 002 02/06/2024 01:21:33 PM Receipt #: 5497980 Requestor: HENDERSON CITY Recorded By: SCHIABLE Pgs: 67 Debbie Conway CLARK COUNTY RECORDER Src: FRONT COUNTER Ofc: HENDERSON BRANCH

For Recorder Use Only

Appl. No. 02-76066-1 My Appl. Expires June 20, 2026

QUITCLAIM DEED

THIS INDENTURE WITNESSETH: That BASIC MANAGEMENT, INC., a corporation organized and existing under the law of Nevada, for a valuable consideration, the receipt and sufficiency of which is hereby acknowledged, do hereby remise, release and forever quitclaim to the CITY OF HENDERSON, a municipal corporation and political subdivision of the State of Nevada, all that real property situate in the City of Henderson, County of Clark, State of Nevada, bounded and described as follows:

(SEE EXHIBIT "A" ATTACHED HERETO AND BY REFERENCE MADE A PART HEREOF)

Together with all and singular the tenements, hereditaments and appurtenances thereunto belonging or in anywise appertaining.

WITNESS My hand(s) this 30 day of bruary 2024. BASIC MANAGEMENT, INC, BY: Stephanie Zimmeriman CEO and CFO STATE OF NEVADA COUNTY OF CLARK This instrument was acknowledged before me on 01 30 24 Station 2 Immerican as CED+CFT of BASIC MANAGEMENT, INC. Notary Public in and for said County and State. My commission expires: 06.20 2026 **BRENDAA HICKS** NOTARY PUBLIC

APN LIST

179-07-299-001 179-07-399-004 179-07-499-005 179-07-899-004 179-17-299-007 179-17-399-001 179-18-599-002 179-18-699-005 179-18-799-002 APN: 179-07-299-001

EXHIBIT 'A'

BOULDER HIGHWAY - COLORADO RIVER COMMISSION TRANSFER

LEGAL DESCRIPTION

A PORTION OF BOULDER HIGHWAY, A PUBLIC RIGHT-OF-WAY, LYING WITHIN SECTION 7, TOWNSHIP 22 SOUTH, RANGE 63 EAST, M.D.M. CITY OF HENDERSON, CLARK COUNTY, NEVADA, MORE PARTICULARLY DESCRIBED AS FOLLOWS:

COMMENCING AT THE SOUTHWEST CORNER OF THE NORTHWEST QUARTER (NW 1/4) OF SAID SECTION 7; THENCE NORTH 0°05'26" WEST, ALONG THE WESTERLY LINE THEREOF, 105.68 FEET TO THE SOUTHERLY RIGHT-OF-WAY LINE OF SAID BOULDER HIGHWAY AND THE POINT OF BEGINNING; THENCE NORTH 0°05'26" WEST, DEPARTING SAID SOUTHERLY RIGHT-OF-WAY LINE AND ALONG SAID WESTERLY LINE, 35.70 FEET TO THE SOUTHEAST CORNER OF THE NORTHEAST QUARTER (NE 1/4) OF SECTION 12, TOWNSHIP 22 SOUTH, RANGE 62 EAST, M.D.M .; THENCE NORTH 0°13'19" EAST, ALONG THE EASTERLY LINE THEREOF, A DISTANCE OF 551.55 FEET TO THE NORTHERLY RIGHT-OF-WAY LINE OF SAID BOULDER HIGHWAY: THENCE SOUTH 42°43'49" EAST, DEPARTING SAID EASTERLY LINE AND ALONG SAID NORTHERLY RIGHT-OF-WAY LINE, 933.56 FEET TO THE SOUTHERLY LINE OF THE NORTHWEST QUARTER (NW 1/4) OF SAID SECTION 7; THENCE SOUTH 89°21'14" WEST, DEPARTING SAID NORTHERLY RIGHT-OF-WAY LINE AND ALONG SAID SOUTHERLY LINE, 538,97 FEET TO SAID SOUTHERLY RIGHT-OF-WAY LINE; THENCE NORTH 42°43'49" WEST, DEPARTING SAID SOUTHERLY LINE AND ALONG SAID SOUTHERLY RIGHT-OF-WAY LINE, 142.39 FEET TO THE POINT OF BEGINNING.

CONTAINING 4.94 ACRES (215,244 SQUARE FEET), MORE OR LESS.


SHEET 1 OF 2

X:\Survey Southern Nevada\Projects\100070423 - Boulder Hwy - COH ROW\LEGAL DESCRIPTIONS\179-07-299-001 CRC OWNERSHIP_LEGAL 1-LEGAL.docx

SOUTH 42°43'49" EAST - BEING THE CENTERLINE OF BOULDER HIGHWAY (STATE ROUTE 582) DESIGNATED AS THE "PN" LINE BETWEEN STATIONS "PN" 306+96.44 AP AND "PN" 699+44.43 POT AS SHOWN THEREOF ON NEVADA DEPARTMENT OF TRANSPORTATION (NDOT) PLAN SET LOCAL PROJECT NUMBER (LPN) 798 - SR-582 ALIGNMENT SURVEY.

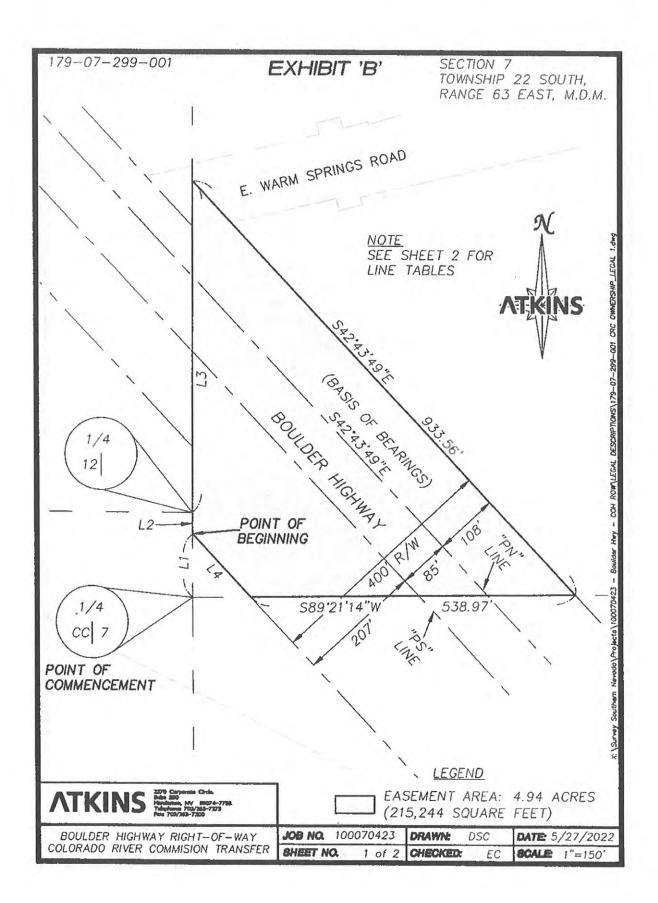
(SEE EXHIBIT 'B' ATTACHED HERETO AND BY THIS REFERENCE MADE A PART HEREOF)

DEREK S. CROWTHER, PLS NEVADA LICENSE NO. 16445 2270 CORPORATE CIRCLE, SUITE 200 HENDERSON, NEVADA 89074 (702) 560-5277



SHEET 2 OF 2

X:\Survey Southern Nevada\Projects\100070423 - Boulder Hwy - COH ROW\LEGAL DESCRIPTIONS\179-07-299-001 CRC OWNERSHIP_LEGAL 1-LEGAL.docx



179-07-299-001

SECTION 7 TOWNSHIP 22 SOUTH, RANGE 63 EAST, M.D.M.

LINE TABLE			
LINE	DIRECTION	LENGTH	
L1	N00'05'26"W	105.68'	
L2	N00°05'26"W	35.70'	
L.3	N00'13'19"E	551.55'	
L4	N42*43'49"W	142.39'	

.

BOULDER HIGHWAY RIGHT-OF-WAY	JOB NO. 100070423	DRAWN: DSC	DATE 5/23/2022
COLORADO RIVER COMMISION TRANSFER	SHEET NO. 2 of 2	CHECKED: EC	SCALE N/A

APN: 179-07-399-001

EXHIBIT 'C' BOULDER HIGHWAY – COLORADO RIVER COMMISSION TRANSFER

LEGAL DESCRIPTION

A PORTION OF BOULDER HIGHWAY, A PUBLIC RIGHT-OF-WAY, LYING WITHIN SECTION 7, TOWNSHIP 22 SOUTH, RANGE 63 EAST, M.D.M. CITY OF HENDERSON, CLARK COUNTY, NEVADA, MORE PARTICULARLY DESCRIBED AS FOLLOWS:

COMMENCING AT THE NORTHWEST CORNER OF THE SOUTHWEST QUARTER (SW 1/4) OF SAID SECTION 7; THENCE NORTH 89°21'14" EAST, ALONG THE NORTHERLY LINE THEREOF, 96.46 FEET TO THE SOUTHERLY RIGHT-OF-WAY LINE OF SAID BOULDER HIGHWAY AND THE **POINT OF BEGINNING**; THENCE DEPARTING SAID SOUTHERLY RIGHT-OF-WAY LINE AND CONTINUING NORTH 89°21'14" EAST, 538.97 FEET TO THE NORTHERLY RIGHT-OF-WAY LINE OF SAID BOULDER HIGHWAY; THENCE SOUTH 42°43'49" EAST, DEPARTING SAID NORTHERLY LINE AND ALONG SAID NORTHERLY RIGHT-OF-WAY LINE, 1778.67 FEET TO THE SOUTHERLY RIGHT-OF-WAY LINE, 1778.67 FEET TO THE SOUTHERLY LINE OF THE NORTH HALF (N 1/2) OF THE SOUTHWEST QUARTER (SW 1/4) OF SAID SECTION 7; THENCE SOUTH 89°21'15" WEST, DEPARTING SAID NORTHERLY RIGHT-OF-WAY LINE AND ALONG SAID SOUTHERLY LINE, 538.97 FEET TO THE SOUTHERLY RIGHT-OF-WAY LINE OF SAID BOULDER HIGHWAY; THENCE NORTH 42°43'49" WEST, DEPARTING SAID SOUTHERLY LINE, 538.97 FEET TO THE SOUTHERLY RIGHT-OF-WAY LINE OF SAID BOULDER HIGHWAY; THENCE NORTH 42°43'49" WEST, DEPARTING SAID SOUTHERLY LINE AND ALONG SAID SOUTHERLY RIGHT-OF-WAY LINE, 1778.66 FEET TO THE **POINT OF BEGINNING**.


CONTAINING 16.33 ACRES (711,466 SQUARE FEET), MORE OR LESS.

X:\Survey Southern Nevada\Projects\100070423 - Boulder Hwy - COH ROW\LEGAL DESCRIPTIONS\179-07-399-001 CRC OWNERSHIP_LEGAL 2-LEGAL.docx

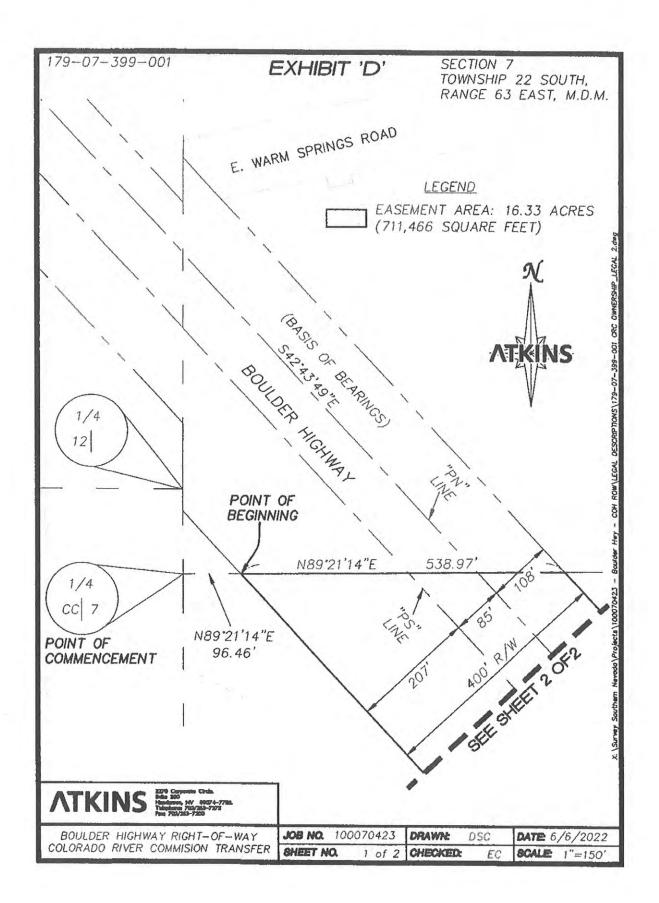
SHEET 1 OF 2

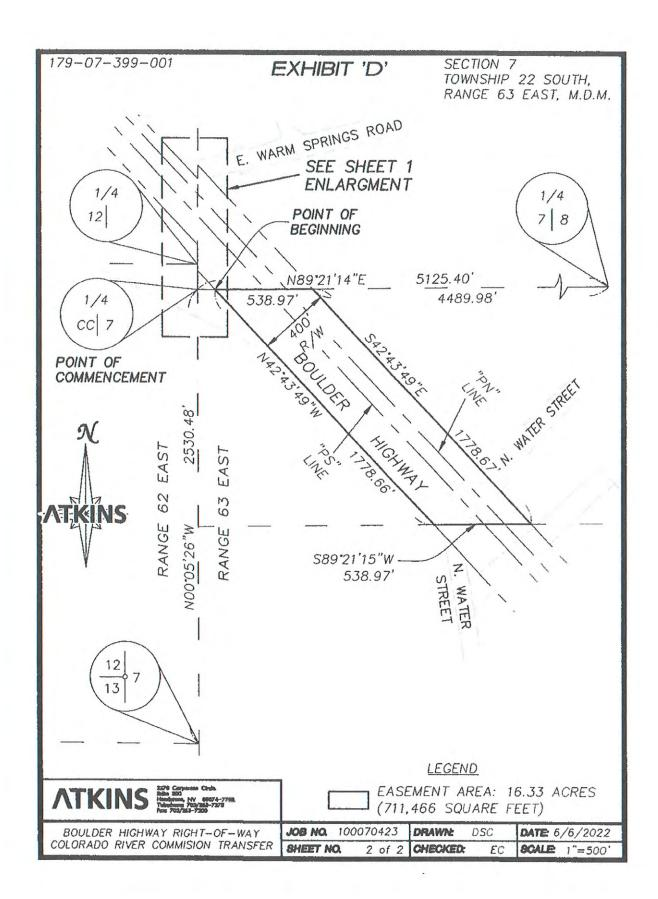
SOUTH 42°43'49" EAST - BEING THE CENTERLINE OF BOULDER HIGHWAY (STATE ROUTE 582) DESIGNATED AS THE "PN" LINE BETWEEN STATIONS "PN" 306+96.44 AP AND "PN" 699+44.43 POT AS SHOWN THEREOF ON NEVADA DEPARTMENT OF TRANSPORTATION (NDOT) PLAN SET LOCAL PROJECT NUMBER (LPN) 798 - SR-582 ALIGNMENT SURVEY.

(SEE EXHIBIT 'D' ATTACHED HERETO AND BY THIS REFERENCE MADE A PART HEREOF)



SHEET 2 OF 2 X:\Survey Southern Nevada\Projects\100070423 - Boulder Hwy • COH ROW\LEGAL DESCRIPTIONS\179-07-399-001 CRC OWNERSHIP_LEGAL 2-LEGAL.docx





APN: 179-07-499-004

EXHIBIT 'E'

BOULDER HIGHWAY - COLORADO RIVER COMMISSION TRANSFER

LEGAL DESCRIPTION

A PORTION OF BOULDER HIGHWAY, A PUBLIC RIGHT-OF-WAY, LYING WITHIN SECTION 7, TOWNSHIP 22 SOUTH, RANGE 63 EAST, M.D.M. CITY OF HENDERSON, CLARK COUNTY, NEVADA, MORE PARTICULARLY DESCRIBED AS FOLLOWS:

COMMENCING AT THE NORTHWEST CORNER OF THE SOUTHWEST QUARTER (SW 1/4) OF SAID SECTION 7; THENCE NORTH 89°21'14" EAST, ALONG THE NORTHERLY LINE THEREOF, 635.42 FEET TO THE NORTHERLY RIGHT-OF-WAY LINE OF SAID BOULDER HIGHWAY; THENCE SOUTH 42°43'49" EAST, DEPARTING SAID NORTHERLY LINE AND ALONG SAID NORTHERLY RIGHT-OF-WAY LINE, 1802.89 FEET TO THE **POINT OF BEGINNING**; THENCE SOUTH 42°43'49" EAST, CONTINUING ALONG SAID NORTHERLY RIGHT-OF-WAY LINE, 950.82 FEET TO THE EASTERLY LINE OF THE SOUTHWEST QUARTER (SW 1/4) OF SAID SECTION 7; THENCE SOUTH 0°42'05" WEST, DEPARTING SAID NORTHERLY RIGHT-OF-WAY LINE, 7; THENCE SOUTH 0°42'05" WEST, DEPARTING SAID NORTHERLY RIGHT-OF-WAY LINE AND ALONG SAID EASTERLY LINE, 581.83 FEET TO THE SOUTHERLY RIGHT-OF-WAY LINE OF SAID BOULDER HIGHWAY; THENCE NORTH 42°43'49" WEST, ALONG SAID SOUTHERLY RIGHT-OF-WAY LINE, 1392.10 FEET; THENCE NORTH 49°57'19" EAST, DEPARTING SAID SOUTHERLY RIGHT-OF-WAY LINE, 400.44 FEET TO THE **POINT OF BEGINNING**.

CONTAINING 10.76 ACRES (468,583 SQUARE FEET), MORE OR LESS.

BASIS OF BEARING

SOUTH 42°43'49" EAST - BEING THE CENTERLINE OF BOULDER HIGHWAY (STATE ROUTE 582) DESIGNATED AS THE "PN" LINE BETWEEN STATIONS "PN" 306+96.44 AP AND "PN" 699+44.43 POT AS SHOWN THEREOF ON NEVADA DEPARTMENT OF TRANSPORTATION (NDOT) PLAN SET LOCAL PROJECT NUMBER (LPN) 798 - SR-582 ALIGNMENT SURVEY.

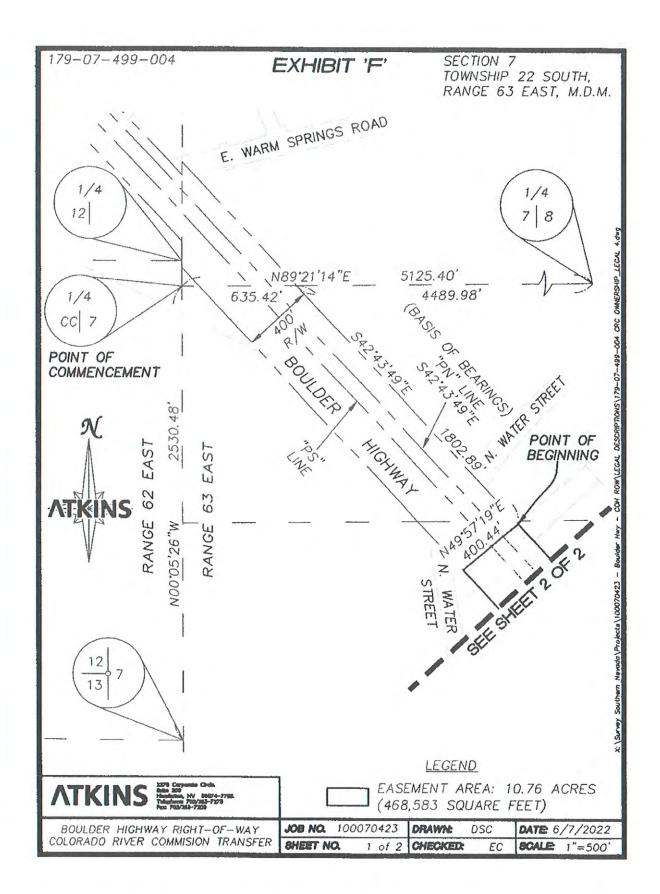
(SEE EXHIBIT 'F' ATTACHED HERETO AND BY THIS REFERENCE MADE A PART HEREOF)

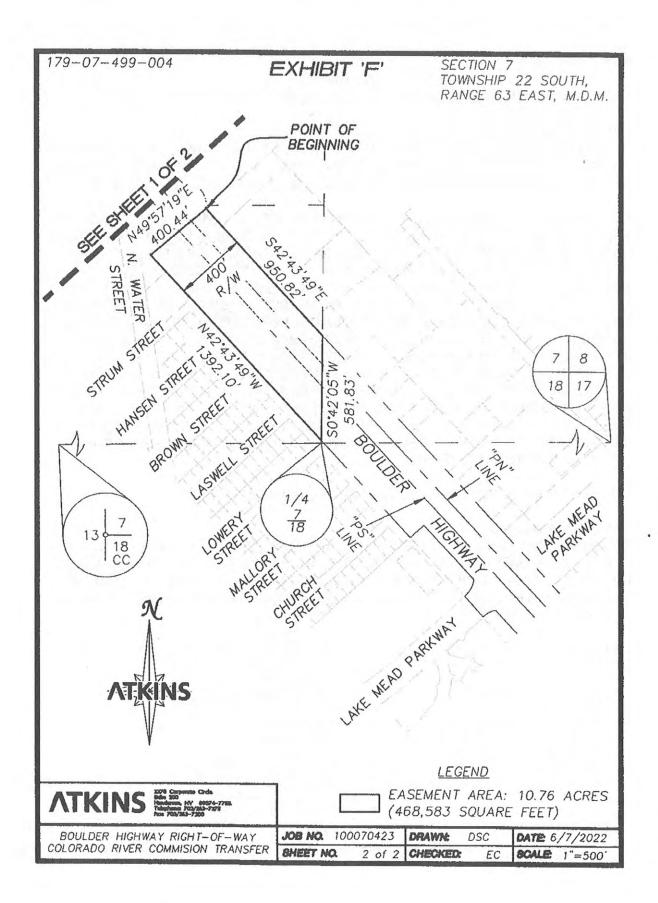
DEREK S. CROWTHER, PLS NEVADA LICENSE NO. 16445 2270 CORPORATE CIRCLE, SUITE 2004 HENDERSON, NEVADA 89074 (702) 560-5277



SHEET 1 OF 1

X:\Survey Southern Nevada\Projects\100070423 - Boulder Hwy - COH ROW\LEGAL DESCRIPTIONS\179-07-499-004 CRC OWNERSHIP_LEGAL 4-LEGALdocx





APN: 179-07-499-005

EXHIBIT 'G'

BOULDER HIGHWAY - COLORADO RIVER COMMISSION TRANSFER

LEGAL DESCRIPTION

A PORTION OF BOULDER HIGHWAY, A PUBLIC RIGHT-OF-WAY, LYING WITHIN SECTION 7, TOWNSHIP 22 SOUTH, RANGE 63 EAST, M.D.M. CITY OF HENDERSON, CLARK COUNTY, NEVADA, MORE PARTICULARLY DESCRIBED AS FOLLOWS:

COMMENCING AT THE NORTHWEST CORNER OF THE SOUTHWEST QUARTER (SW 1/4) OF SAID SECTION 7; THENCE NORTH 89°21'14" EAST, ALONG THE NORTHERLY LINE THEREOF, 635.42 FEET TO THE NORTHERLY RIGHT-OF-WAY LINE OF SAID BOULDER HIGHWAY; THENCE SOUTH 42°43'49" EAST, DEPARTING SAID NORTHERLY LINE AND ALONG SAID NORTHERLY RIGHT-OF-WAY LINE, 1778.67 FEET TO THE NORTHERLY LINE OF THE SOUTH HALF (S 1/2) OF THE SOUTHWEST QUARTER (SW 1/4) OF SAID SECTION 7 AND THE **POINT OF BEGINNING**; THENCE SOUTH 42°43'49" EAST, DEPARTING SAID NORTHERLY LINE AND CONTINUING ALONG SAID NORTHERLY RIGHT-OF-WAY LINE, 24.22 FEET; THENCE SOUTH 49°57'19" WEST, DEPARTING SAID NORTHERLY RIGHT-OF-WAY LINE, 400.44 FEET TO THE SOUTHERLY RIGHT-OF-WAY LINE OF SAID BOULDER HIGHWAY; THENCE NORTH 42°43'49" WEST, ALONG SAID NORTHERLY RIGHT-OF-WAY LINE, 366.69 FEET TO SAID NORTHERLY LINE, THENCE NORTH 89°21'15" EAST, DEPARTING SAID SOUTHERLY RIGHT-OF-WAY LINE, 366.69 FEET TO SAID NORTHERLY LINE, THENCE NORTH 89°21'15" EAST, DEPARTING SAID SOUTHERLY RIGHT-OF-WAY LINE, 366.69 FEET TO SAID NORTHERLY LINE, THENCE NORTH 89°21'15" EAST, DEPARTING SAID SOUTHERLY RIGHT-OF-WAY LINE, 366.69 FEET TO THE **POINT OF BEGINNING**.


CONTAINING 1.79 ACRES (78,183 SQUARE FEET), MORE OR LESS.

BASIS OF BEARING

SOUTH 42°43'49" EAST - BEING THE CENTERLINE OF BOULDER HIGHWAY (STATE ROUTE 582) DESIGNATED AS THE "PN" LINE BETWEEN STATIONS "PN" 306+96.44 AP AND "PN" 699+44.43 POT AS SHOWN THEREOF ON NEVADA DEPARTMENT OF TRANSPORTATION (NDOT) PLAN SET LOCAL PROJECT NUMBER (LPN) 798 - SR-582 ALIGNMENT SURVEY.

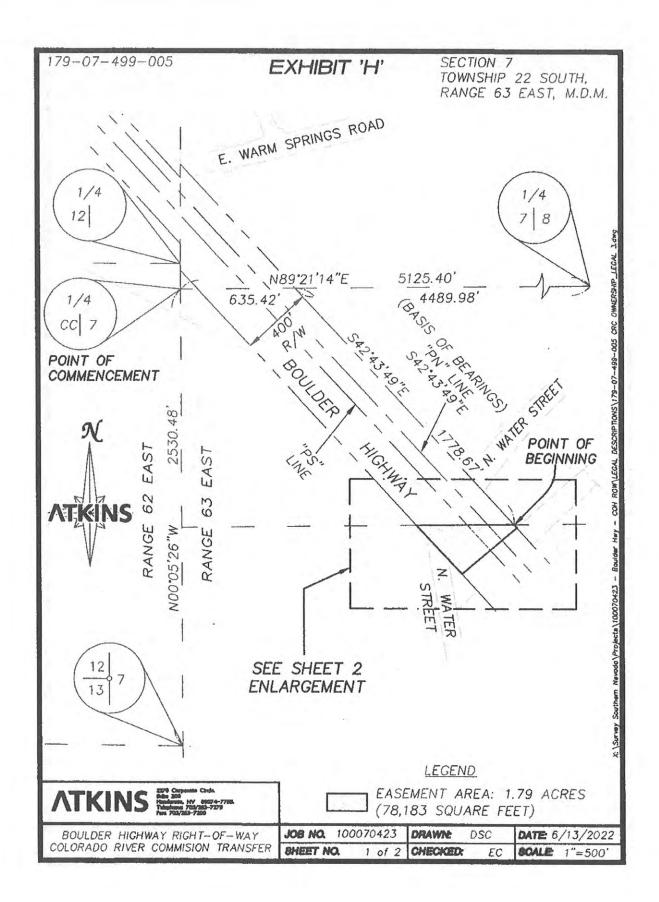
(SEE EXHIBIT 'H' ATTACHED HERETO AND BY THIS REFERENCE MADE A PART HEREOF)

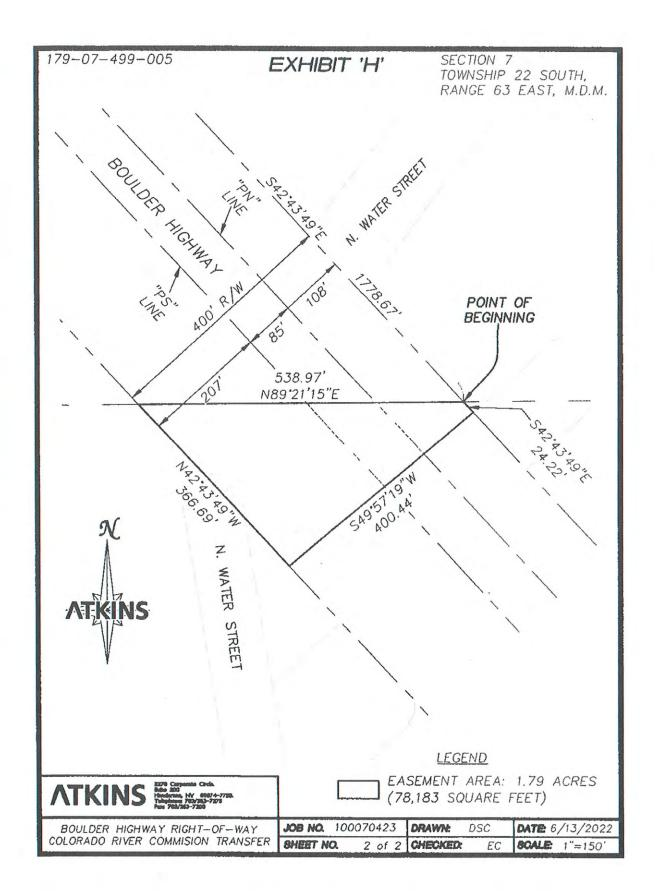
DEREK S. CROWTHER, PLS NEVADA LICENSE NO. 16445 2270 CORPORATE CIRCLE, SUITE 200 HENDERSON, NEVADA 89074 (702) 560-5277



SHEET 1 OF 1

X:\Survey Southern Nevada\Projects\100070423 - Boulder Hwy - COH ROW\LEGAL DESCRIPTIONS\179-07-499-005 CRC OWNERSHIP_LEGAL 3-LEGAL.docx





APN: 179-07-899-004

EXHIBIT 'I'

BOULDER HIGHWAY - COLORADO RIVER COMMISSION TRANSFER

LEGAL DESCRIPTION

A PORTION OF BOULDER HIGHWAY, A PUBLIC RIGHT-OF-WAY, LYING WITHIN SECTION 7, TOWNSHIP 22 SOUTH, RANGE 63 EAST, M.D.M. CITY OF HENDERSON, CLARK COUNTY, NEVADA, MORE PARTICULARLY DESCRIBED AS FOLLOWS:

COMMENCING AT THE NORTHWEST CORNER OF THE SOUTHWEST QUARTER (SW 1/4) OF SAID SECTION 7; THENCE NORTH 89°21'14" EAST, ALONG THE NORTHERLY LINE THEREOF, 635.42 FEET TO THE NORTHERLY RIGHT-OF-WAY LINE OF SAID BOULDER HIGHWAY; THENCE SOUTH 42°43'49" EAST, DEPARTING SAID NORTHERLY LINE AND ALONG SAID NORTHERLY RIGHT-OF-WAY LINE, 2753.71 FEET TO THE EASTERLY LINE OF THE SOUTHWEST OUARTER (SW 1/4) OF SAID SECTION 7 AND THE POINT OF BEGINNING; THENCE SOUTH 42°43'49" EAST, DEPARTING SAID EASTERLY LINE AND CONTINUING ALONG SAID NORTHERLY RIGHT-OF-WAY LINE, 803.83 FEET TO THE SOUTHERLY LINE OF THE SOUTHEAST QUARTER (SE 1/4) OF SAID SECTION 7; THENCE SOUTH 89°22'09" WEST, DEPARTING SAID NORTHERLY RIGHT-OF-WAY LINE AND ALONG SAID SOUTHERLY LINE, 539.10 FEET TO THE SOUTHERLY RIGHT-OF-WAY LINE OF SAID BOULDER HIGHWAY; THENCE NORTH 42°43'49" WEST, DEPARTING SAID SOUTHERLY LINE AND ALONG SAID SOUTHERLY RIGHT-OF-WAY LINE, 19.89 FEET TO SAID EASTERLY LINE; THENCE NORTH 00°42'05" EAST, DEPARTING SAID SOUTHERLY RIGHT-OF-WAY LINE AND ALONG SAID EASTERLY LINE, 581,83 FEET TO THE POINT OF BEGINNING.

CONTAINING 3.78 ACRES (164,745 SQUARE FEET), MORE OR LESS.


X:\Survey Southern Nevada\Projects\100070423 - Boulder Hwy - COH ROW\LEGAL DESCRIPTIONS\179-07-899-004 CRC OWNERSHIP_LEGAL 5-LEGAL docx

SHEET 1 OF 2

SOUTH 42°43'49" EAST - BEING THE CENTERLINE OF BOULDER HIGHWAY (STATE ROUTE 582) DESIGNATED AS THE "PN" LINE BETWEEN STATIONS "PN" 306+96.44 AP AND "PN" 699+44.43 POT AS SHOWN THEREOF ON NEVADA DEPARTMENT OF TRANSPORTATION (NDOT) PLAN SET LOCAL PROJECT NUMBER (LPN) 798 - SR-582 ALIGNMENT SURVEY.

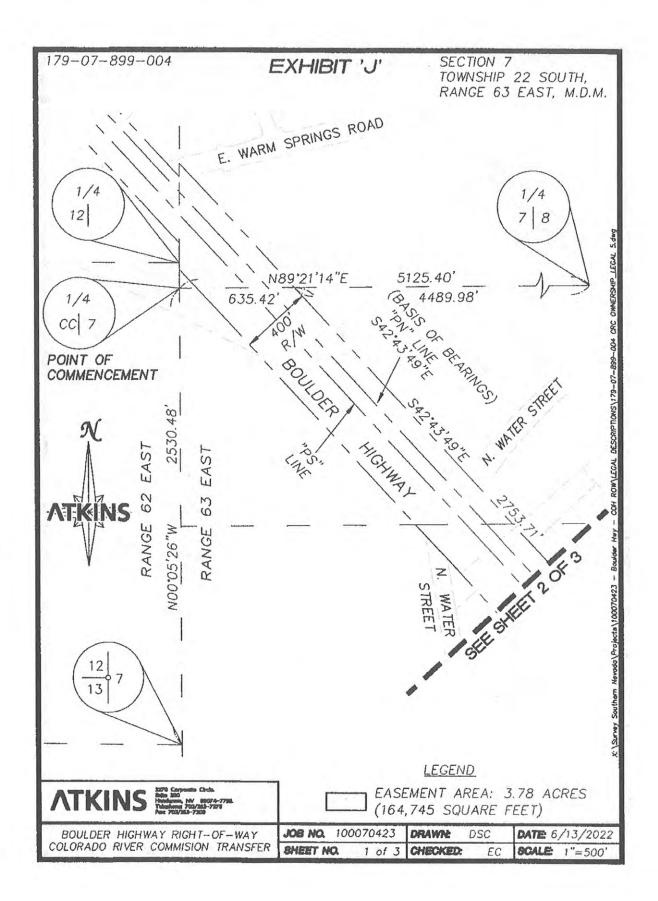
(SEE EXHIBIT 'J' ATTACHED HERETO AND BY THIS REFERENCE MADE A PART HEREOF)

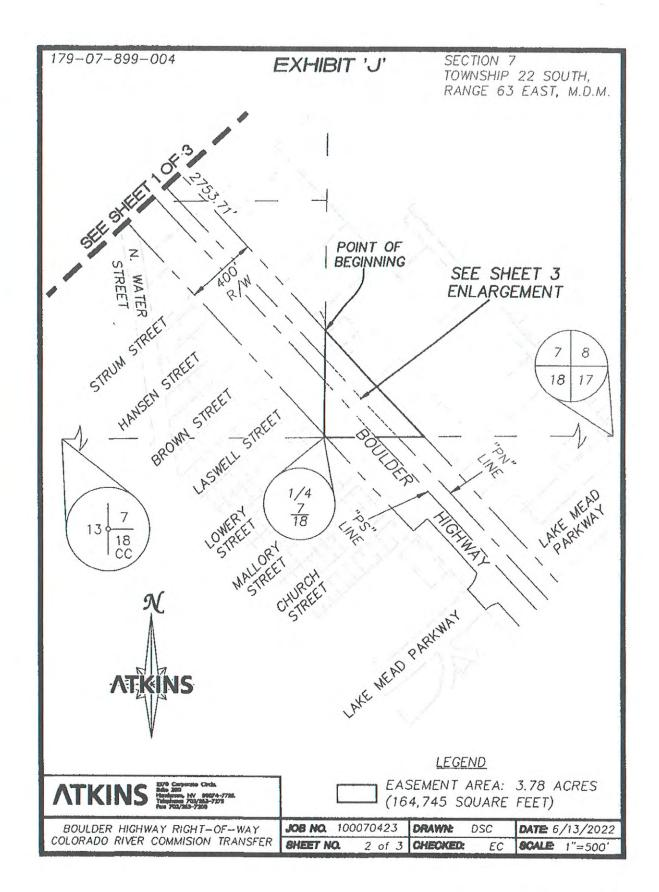
DEREK S. CROWTHER, PLS NEVADA LICENSE NO. 16445 2270 CORPORATE CIRCLE, SUITE 200 HENDERSON, NEVADA 89074 (702) 560-5277

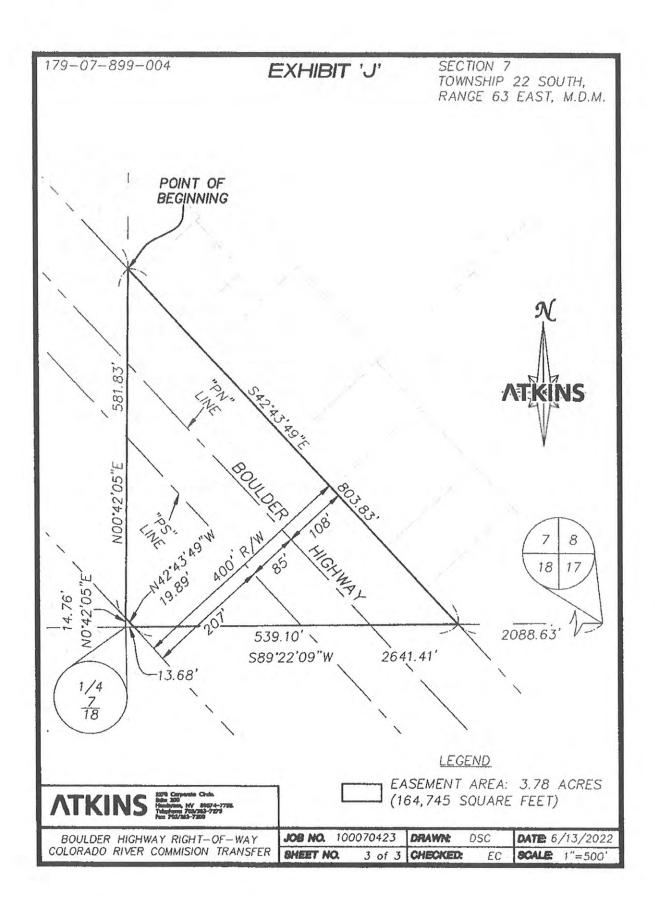


SHEET 2 OF 2

X:\Survey Southern Nevada\Projects\100070423 - Boulder Hwy - COH ROW\LEGAL DESCRIPTIONS\179-07-899-004 CRC OWNERSHIP_LEGAL 5-LEGAL.docx







APN: 179-17-299-007

EXHIBIT 'K'

BOULDER HIGHWAY - COLORADO RIVER COMMISSION TRANSFER

LEGAL DESCRIPTION

A PORTION OF BOULDER HIGHWAY, A PUBLIC RIGHT-OF-WAY, LYING WITHIN SECTION 17, TOWNSHIP 22 SOUTH, RANGE 63 EAST, M.D.M. CITY OF HENDERSON, CLARK COUNTY, NEVADA, MORE PARTICULARLY DESCRIBED AS FOLLOWS:

COMMENCING AT THE NORTHWEST CORNER OF THE SOUTHWEST QUARTER (SW 1/4) OF SECTION 7, TOWNSHIP 22 SOUTH, RANGE 63 EAST, M.D.M.; THENCE NORTH 89°21'14" EAST, ALONG THE NORTHERLY LINE THEREOF, 635.42 FEET TO THE NORTHERLY RIGHT-OF-WAY LINE OF SAID BOULDER HIGHWAY; THENCE SOUTH 42°43'49" EAST, DEPARTING SAID NORTHERLY LINE AND ALONG SAID NORTHERLY RIGHT-OF-WAY LINE, 6649.75 FEET TO THE WESTERLY LINE OF THE NORTHWEST QUARTER (NW1/4) OF SAID SECTION 17 AND THE **POINT OF BEGINNING**; THENCE SOUTH 42°43'49" EAST, DEPARTING SAID WESTERLY LINE AND CONTINUING ALONG SAID NORTHERLY RIGHT-OF-WAY LINE, 464.66 FEET TO THE SOUTHERLY LINE OF THE NORTHWEST QUARTER (NW1/4) OF SAID NORTHERLY RIGHT-OF-WAY LINE, 464.66 FEET TO THE SOUTHERLY LINE OF THE NORTHWEST QUARTER (NW1/4) OF SAID SECTION 17; THENCE SOUTH 89°29'08" WEST, DEPARTING SAID NORTHERLY RIGHT-OF-WAY LINE AND ALONG SAID SOUTHERLY LINE, 313.85 FEET TO SAID WESTERLY LINE; THENCE NORTH 0°14'33" WEST, ALONG SAID WESTERLY LINE, 344.14 FEET TO THE **POINT OF BEGINNING**.

CONTAINING 1.24 ACRES (54,003 SQUARE FEET), MORE OR LESS.

SHEET 1 OF 2

SOUTH 42°43'49" EAST - BEING THE CENTERLINE OF BOULDER HIGHWAY (STATE ROUTE 582) DESIGNATED AS THE "PN" LINE BETWEEN STATIONS "PN" 306+96.44 AP AND "PN" 699+44.43 POT AS SHOWN THEREOF ON NEVADA DEPARTMENT OF TRANSPORTATION (NDOT) PLAN SET LOCAL PROJECT NUMBER (LPN) 798 - SR-582 ALIGNMENT SURVEY.

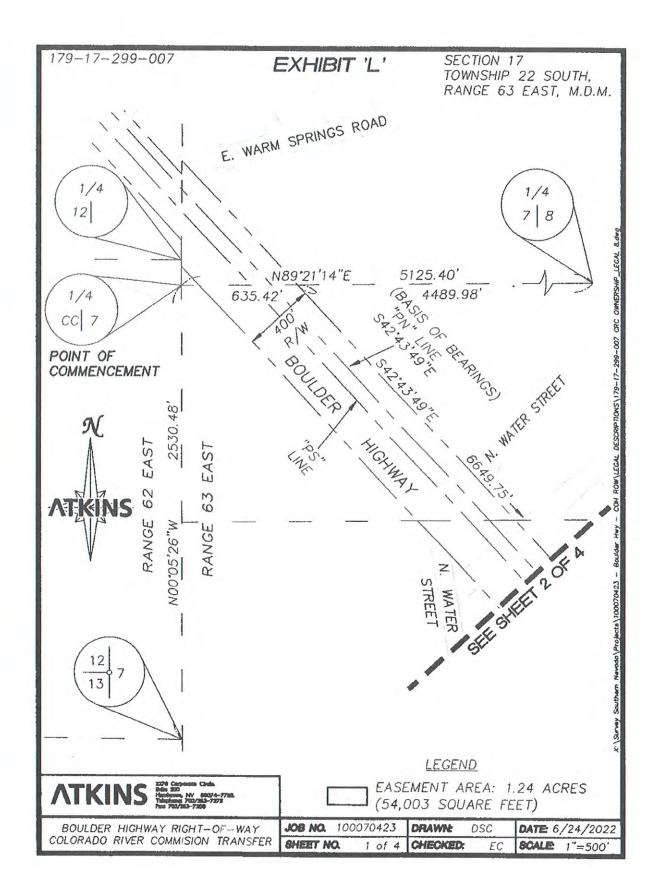
(SEE EXHIBIT 'L' ATTACHED HERETO AND BY THIS REFERENCE MADE A PART HEREOF)

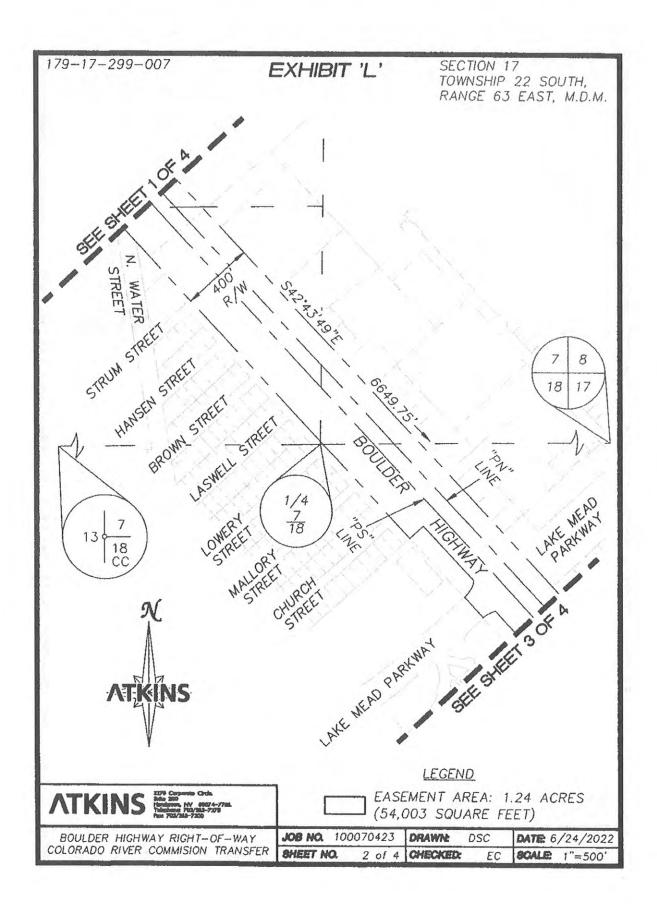
DEREK S. CROWTHER, PLS NEVADA LICENSE NO. 16445 2270 CORPORATE CIRCLE, SUITE 200 HENDERSON, NEVADA 89074 (702) 560-5277

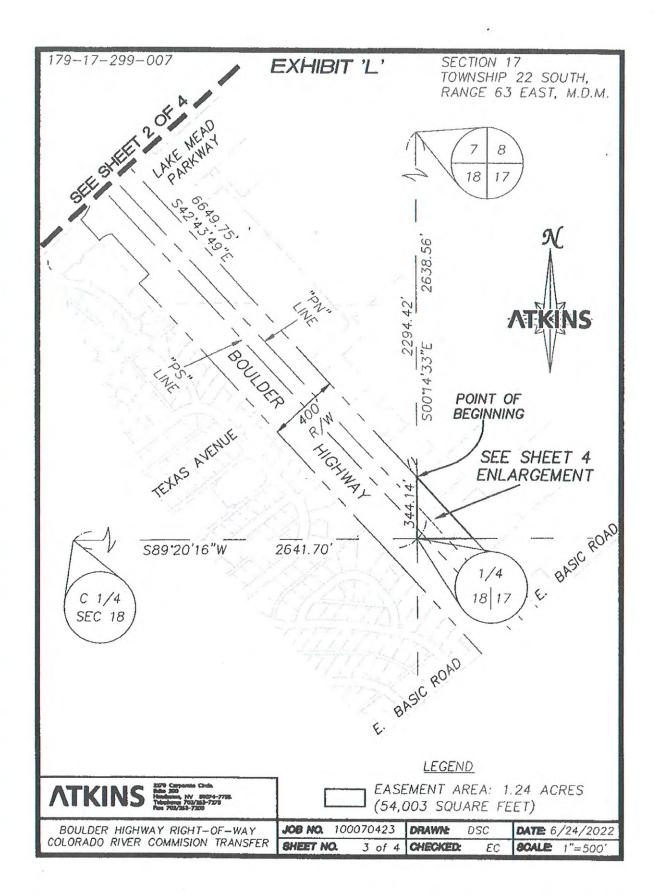


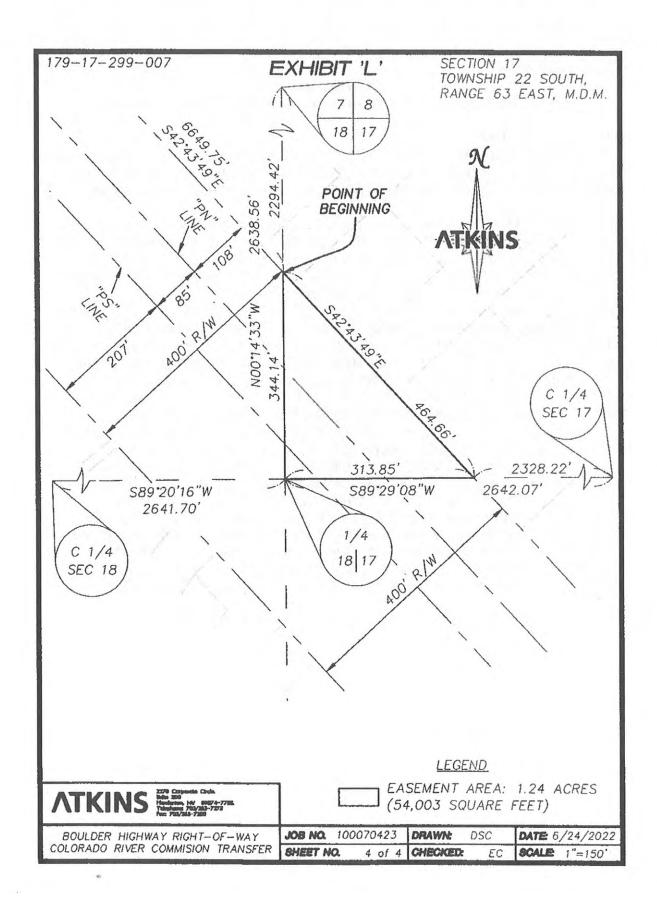
SHEET 2 OF 2

X:\Survey Southern Nevada\Projects\100070423 - Boulder Hwy - COH ROW\LEGAL DESCRIPTIONS\179-17-299-007 CRC OWNERSHIP_LEGAL B-LEGAL.docx









APN: 179-17-399-001

EXHIBIT 'M'

BOULDER HIGHWAY - COLORADO RIVER COMMISSION TRANSFER

LEGAL DESCRIPTION

A PORTION OF BOULDER HIGHWAY, A PUBLIC RIGHT-OF-WAY, LYING WITHIN SECTION 17, TOWNSHIP 22 SOUTH, RANGE 63 EAST, M.D.M. CITY OF HENDERSON, CLARK COUNTY, NEVADA, MORE PARTICULARLY DESCRIBED AS FOLLOWS:

COMMENCING AT THE NORTHWEST CORNER OF THE SOUTHWEST QUARTER (SW 1/4) OF SECTION 7, TOWNSHIP 22 SOUTH, RANGE 63 EAST, M.D.M.; THENCE NORTH 89°21'14" EAST, ALONG THE NORTHERLY LINE THEREOF, 635.42 FEET TO THE NORTHERLY RIGHT-OF-WAY LINE OF SAID BOULDER HIGHWAY: THENCE SOUTH 42°43'49" EAST, DEPARTING SAID NORTHERLY LINE AND ALONG SAID NORTHERLY RIGHT-OF-WAY LINE, 7114.41 FEET TO THE NORTHERLY LINE OF THE SOUTHWEST QUARTER (SW1/4) OF SAID SECTION 17 AND THE POINT OF BEGINNING; THENCE SOUTH 42°43'49" EAST, DEPARTING SAID NORTHERLY LINE AND CONTINUING ALONG SAID NORTHERLY RIGHT-OF-WAY LINE, 1783.38 FEET TO THE SOUTHERLY LINE OF THE NORTH HALF (N1/2) OF THE SOUTHWEST QUARTER (SW1/4) OF SAID SECTION 17; THENCE SOUTH 89°28'34" WEST, DEPARTING SAID NORTHERLY RIGHT-OF-WAY LINE AND ALONG SAID SOUTHERLY LINE, 540.01 FEET TO THE SOUTHERLY RIGHT-OF-WAY LINE OF SAID BOULDER HIGHWAY; THENCE NORTH 42°43'49" WEST, DEPARTING SAID SOUTHERLY LINE AND ALONG SAID SOUTHERLY RIGHT-OF-WAY LINE, 1448.50 FEET TO THE WESTERLY LINE OF THE SOUTHWEST QUARTER (SW1/4) OF SAID SECTION 17; THENCE NORTH 0°15'03" WEST, DEPARTING SAID SOUTHERLY RIGHT-OF-WAY LINE AND ALONG SAID WESTERLY LINE, 248.11 FEET TO THE NORTHWEST CORNER OF THE SOUTHWEST QUARTER (SW1/4) OF SAID SECTION 17; THENCE NORTH 89°29'08" EAST, DEPARTING SAID WESTERLY LINE AND ALONG THE NORTHERLY LINE OF THE SOUTHWEST QUARTER (SW1/4) OF SAID SECTION 17, A DISTANCE OF 313.85 FEET TO THE POINT OF BEGINNING.

CONTAINING 15.73 ACRES (685,309 SQUARE FEET), MORE OR LESS.

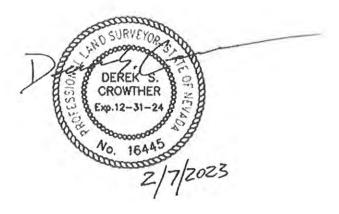
SHEET 1 OF 2

X:\Survey Southern Nevada\Projects\100070423 - Boulder Hwy - COH ROW\LEGAL DESCRIPTIONS\179-17-399-001 CRC OWNERSHIP_LEGAL 10-LEGAL.docx

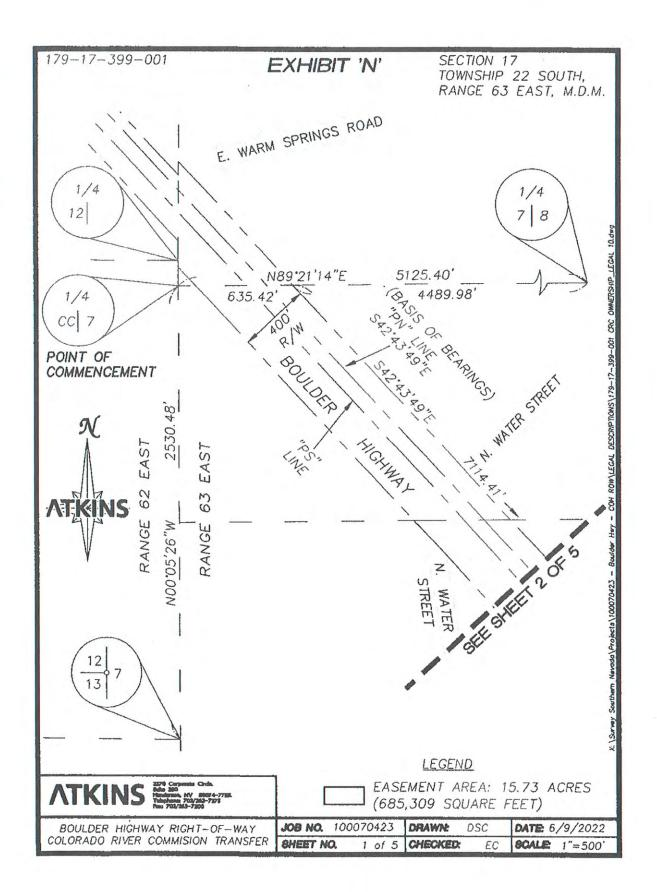
SOUTH 42°43'49" EAST - BEING THE CENTERLINE OF BOULDER HIGHWAY (STATE ROUTE 582) DESIGNATED AS THE "PN" LINE BETWEEN STATIONS "PN" 306+96.44 AP AND "PN" 699+44.43 POT AS SHOWN THEREOF ON NEVADA DEPARTMENT OF TRANSPORTATION (NDOT) PLAN SET LOCAL PROJECT NUMBER (LPN) 798 - SR-582 ALIGNMENT SURVEY.

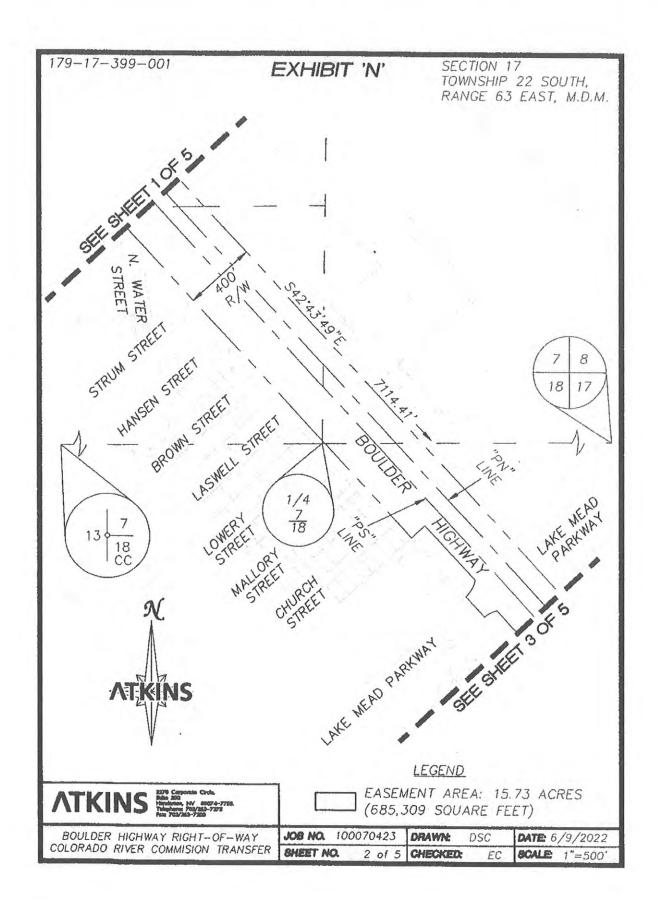
(SEE EXHIBIT 'N' ATTACHED HERETO AND BY THIS REFERENCE MADE A PART HEREOF)

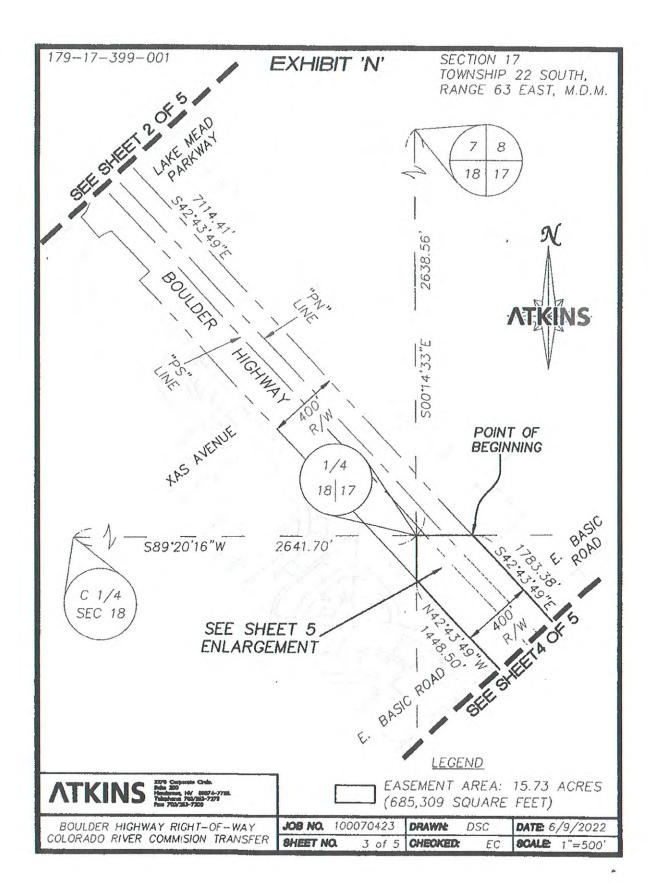
DEREK S. CROWTHER, PLS NEVADA LICENSE NO. 16445 2270 CORPORATE CIRCLE, SUITE 200 HENDERSON, NEVADA 89074 (702) 560-5277

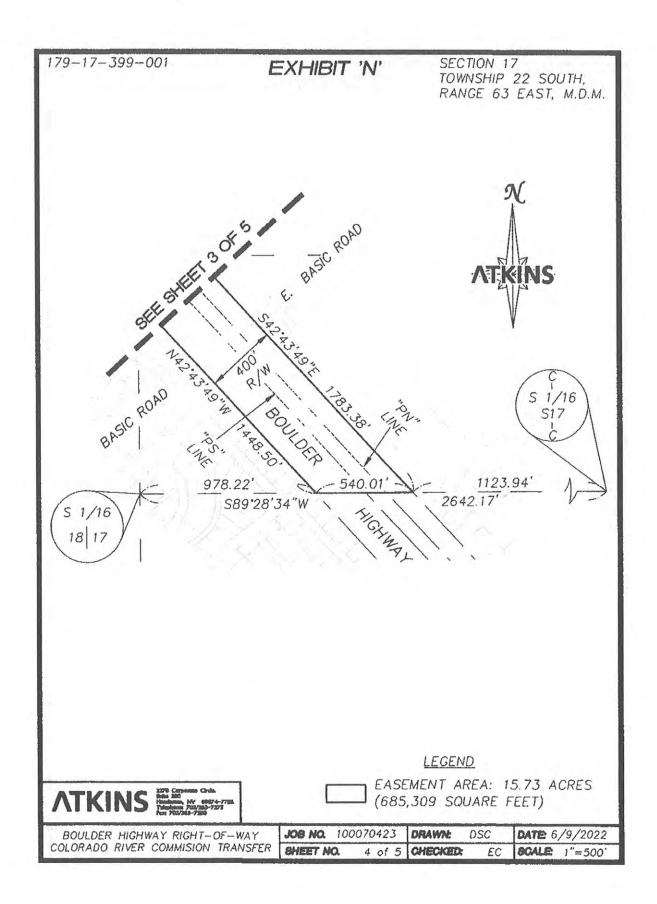


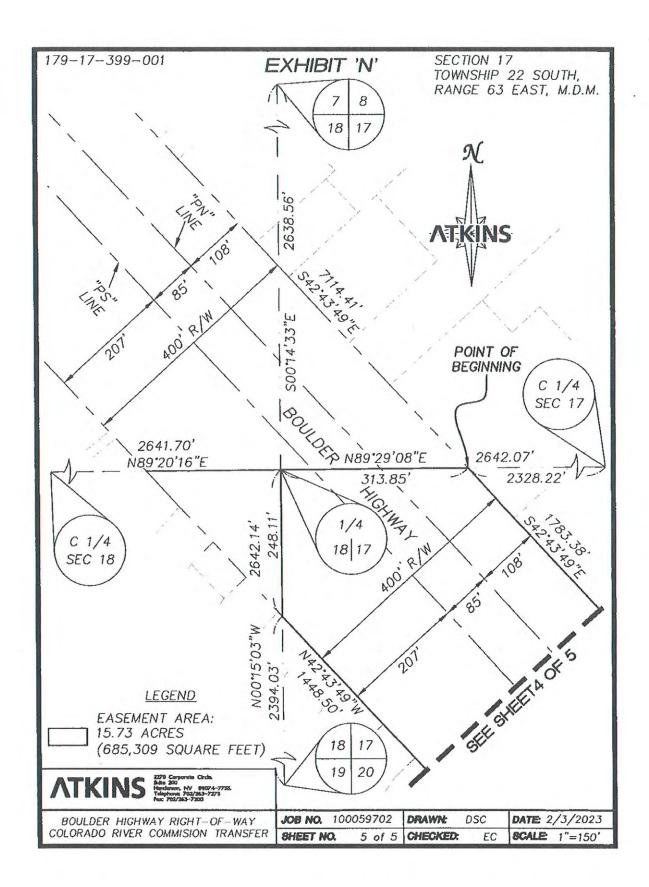
SHEET 2 OF 2 X:\Survey Southern Nevada\Projects\100070423 - Boulder Hwy - COH ROW\LEGAL DESCRIPTIONS\179-17-399-001 CRC OWNERSHIP_LEGAL 10-LEGAL.docx











.

APN: 179-17-499-006

EXHIBIT 'O'

BOULDER HIGHWAY - COLORADO RIVER COMMISSION TRANSFER

LEGAL DESCRIPTION

A PORTION OF BOULDER HIGHWAY, A PUBLIC RIGHT-OF-WAY, LYING WITHIN SECTION 17, TOWNSHIP 22 SOUTH, RANGE 63 EAST, M.D.M. CITY OF HENDERSON, CLARK COUNTY, NEVADA, MORE PARTICULARLY DESCRIBED AS FOLLOWS:

COMMENCING AT THE NORTHWEST CORNER OF THE SOUTHWEST QUARTER (SW 1/4) OF SECTION 7, TOWNSHIP 22 SOUTH, RANGE 63 EAST, M.D.M., THENCE NORTH 89°21'14" EAST, ALONG THE NORTHERLY LINE THEREOF, 635.42 FEET TO THE NORTHERLY RIGHT-OF-WAY LINE OF SAID BOULDER HIGHWAY: THENCE SOUTH 42°43'49" EAST, DEPARTING SAID NORTHERLY LINE AND ALONG SAID NORTHERLY RIGHT-OF-WAY LINE, 8897.79 FEET TO THE NORTHERLY LINE OF THE SOUTH HALF (S1/2) OF THE SOUTHWEST QUARTER (SW1/4) OF SAID SECTION 17 AND THE POINT OF BEGINNING; THENCE SOUTH 42°43'49" EAST, DEPARTING SAID NORTHERLY LINE AND CONTINUING ALONG SAID NORTHERLY RIGHT-OF-WAY LINE, 1664.30 FEET TO THE EASTERLY LINE OF THE SOUTH HALF (\$1/2) OF THE SOUTHWEST QUARTER (SW1/4) OF SAID SECTION 17; THENCE SOUTH 0°15'06" EAST, DEPARTING SAID NORTHERLY RIGHT-OF-WAY LINE LINE AND ALONG SAID EAST LINE, 87.68 FEET TO THE SOUTHEAST CORNER OF THE SOUTHWEST QUARTER (SW1/4) OF SAID SECTION 17; THENCE SOUTH 89°27'48" WEST, DEPARTING SAID EAST LINE AND ALONG THE SOUTHERLY LINE OF THE SOUTHWEST QUARTER (SW1/4) OF SAID SECTION 17, A DISTANCE OF 459.98 FEET TO THE SOUTHERLY RIGHT-OF-WAY LINE OF SAID BOULDER HIGHWAY; THENCE NORTH 42°43'49" WEST, DEPARTING SAID SOUTHERLY LINE AND ALONG SAID SOUTHERLY RIGHT-OF-WAY LINE, 1782.80 FEET TO SAID NORTHERLY LINE OF THE SOUTH HALF (\$1/2) OF THE SOUTHWEST QUARTER (\$W1/4) OF SECTION 17; THENCE NORTH 89°28'34" EAST, DEPARTING SAID SOUTHERLY RIGHT-OF-WAY LINE AND ALONG SAID NORTHERLY LINE, 540.01 FEET TO THE POINT OF BEGINNING.

CONTAINING 16.29 ACRES (709,586 SQUARE FEET), MORE OR LESS.


SHEET 1 OF 2

X:\Survey Southern Nevada\Projects\100070423 - Boulder Hwy • COH ROW\LEGAL DESCRIPTIONS\179•17•499-006 CRC OWNERSHIP_LEGAL 11-LEGALdocx

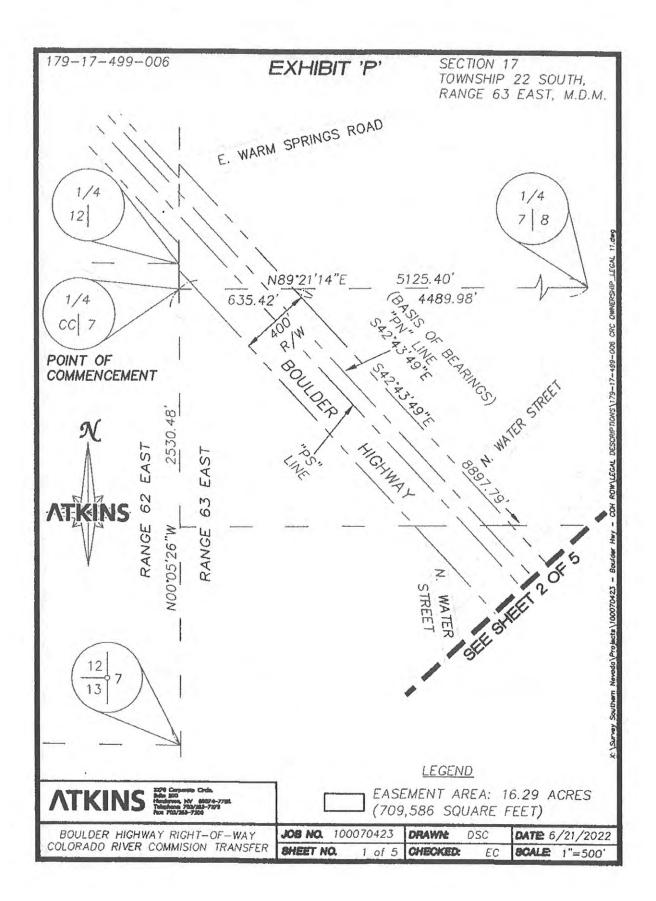
SOUTH 42°43'49" EAST - BEING THE CENTERLINE OF BOULDER HIGHWAY (STATE ROUTE 582) DESIGNATED AS THE "PN" LINE BETWEEN STATIONS "PN" 306+96.44 AP AND "PN" 699+44.43 POT AS SHOWN THEREOF ON NEVADA DEPARTMENT OF TRANSPORTATION (NDOT) PLAN SET LOCAL PROJECT NUMBER (LPN) 798 - SR-582 ALIGNMENT SURVEY.

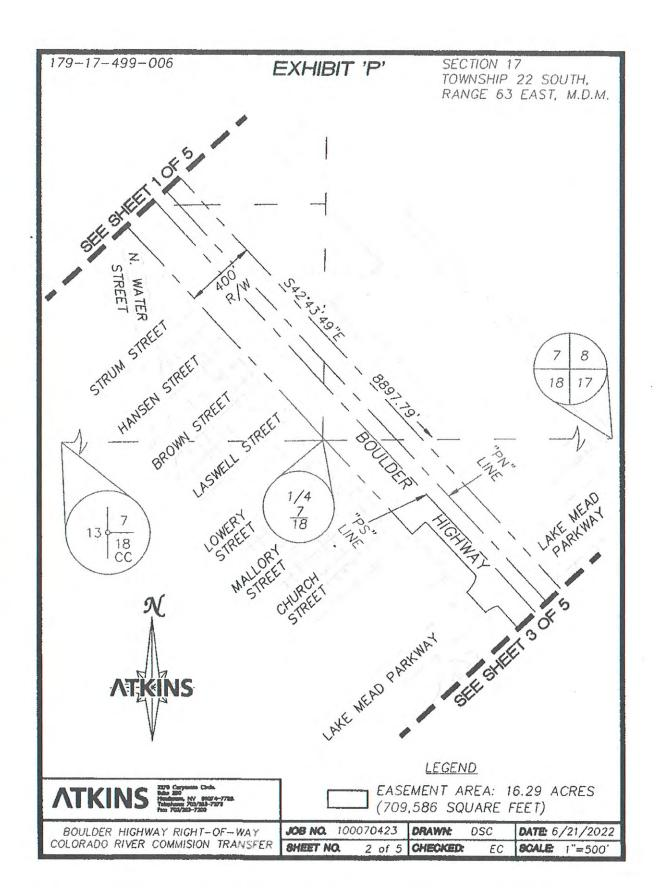
(SEE EXHIBIT 'P' ATTACHED HERETO AND BY THIS REFERENCE MADE A PART HEREOF)

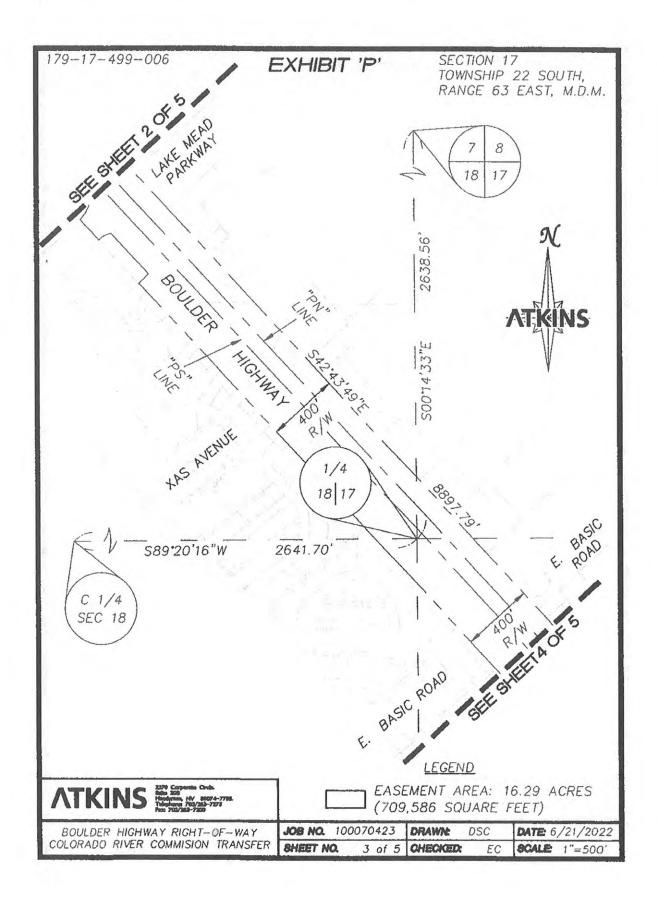
DEREK S. CROWTHER, PLS NEVADA LICENSE NO. 16445 2270 CORPORATE CIRCLE, SUITE 200 HENDERSON, NEVADA 89074 (702) 560-5277

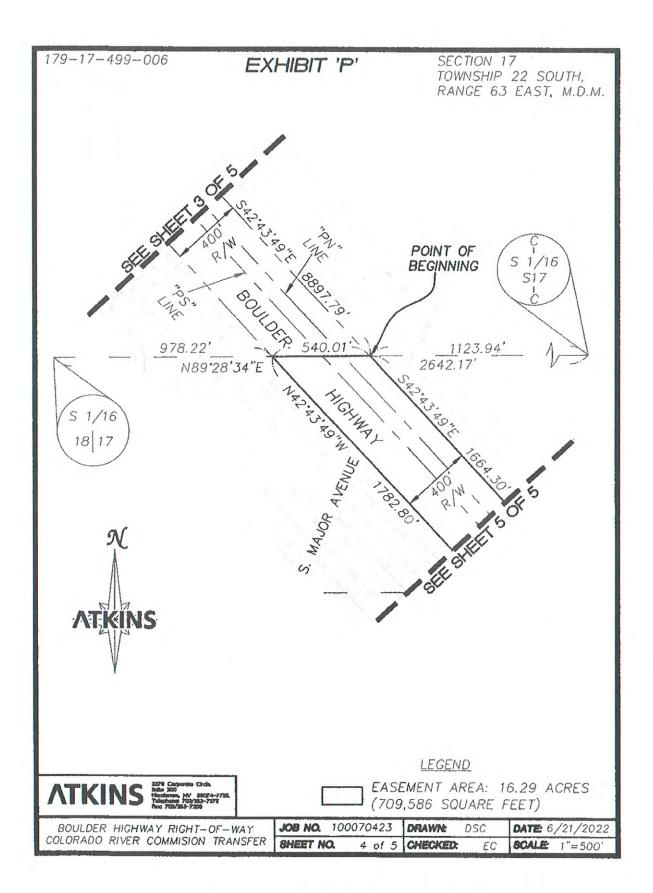


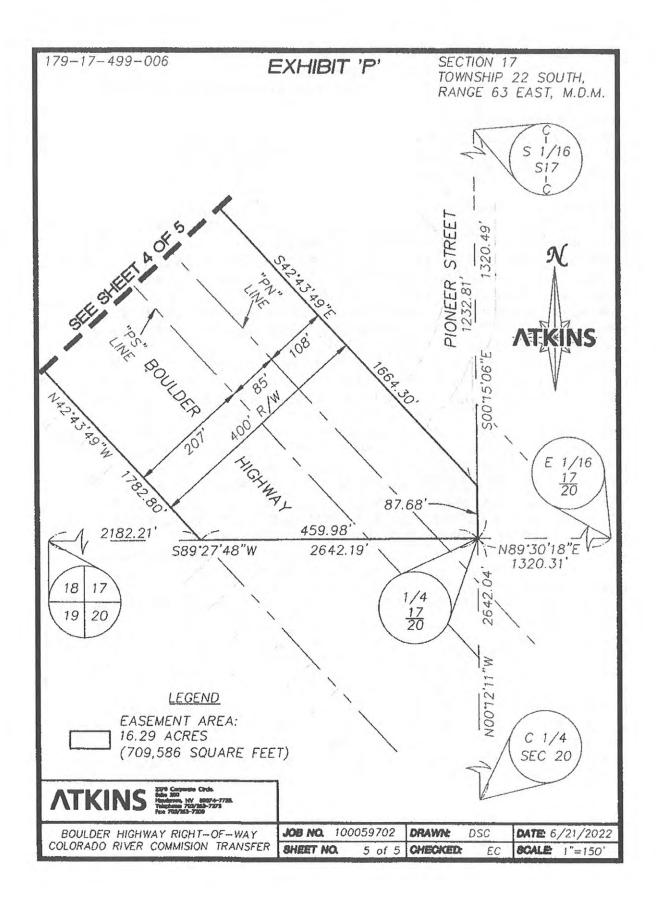
SHEET 2 OF 2 X:\Survey Southern Nevada\Projects\100070423 · Boulder Hwy - COH ROW\LEGAL DESCRIPTIONS\179-17-499-006 CRC OWNERSHIP_LEGAL 11-LEGALdocx











APN: 179-18-599-002

EXHIBIT 'Q'

BOULDER HIGHWAY - COLORADO RIVER COMMISSION TRANSFER

LEGAL DESCRIPTION

A PORTION OF BOULDER HIGHWAY, A PUBLIC RIGHT-OF-WAY, LYING WITHIN SECTION 18, TOWNSHIP 22 SOUTH, RANGE 63 EAST, M.D.M. CITY OF HENDERSON, CLARK COUNTY, NEVADA, MORE PARTICULARLY DESCRIBED AS FOLLOWS:

COMMENCING AT THE NORTHWEST CORNER OF THE SOUTHWEST QUARTER (SW 1/4) OF SECTION 7, TOWNSHIP 22 SOUTH, RANGE 63 EAST, M.D.M.; THENCE NORTH 89°21'14" EAST, ALONG THE NORTHERLY LINE THEREOF, 635.42 FEET TO THE NORTHERLY RIGHT-OF-WAY LINE OF SAID BOULDER HIGHWAY; THENCE SOUTH 42°43'49" EAST, DEPARTING SAID NORTHERLY LINE AND ALONG SAID NORTHERLY RIGHT-OF-WAY LINE, 3557.54 FEET TO THE NORTH LINE OF THE NORTHEAST QUARTER (NE1/4) OF SAID SECTION 18 AND THE POINT OF BEGINNING; THENCE SOUTH 42°43'49" EAST, DEPARTING SAID NORTHERLY SECTIONAL LINE AND CONTINUING ALONG SAID NORTHERLY RIGHT-OF-WAY LINE, 669.29 FEET TO THE NORTHERLY RIGHT-OF-WAY LINE OF LAKE MEAD PARKWAY; THENCE NORTH 47°13'26" EAST, DEPARTING SAID NORTHERLY RIGHT-OF-WAY LINE OF BOULDER HIGHWAY AND ALONG SAID NORTHERLY RIGHT-OF-WAY LINE OF LAKE MEAD PARKWAY, 740.08 FEET TO SAID NORTHERLY SECTIONAL LINE; THENCE NORTH 89°22'09" EAST, DEPARTING SAID NORTHERLY RIGHT-OF-WAY LINE AND ALONG SAID NORTHERLY SECTIONAL LINE, 594.99 FEET TO THE SOUTHERLY RIGHT-OF-WAY LINE OF LAKE MEAD PARKWAY AND THE BEGINNING OF A NON-TANGENT CURVE CONCAVE NORTHWESTERLY HAVING A RADIUS OF 10200.00 FEET, A RADIAL LINE TO SAID BEGINNING BEARS SOUTH 43°28'25" EAST: THENCE SOUTHWESTERLY ALONG SAID SOUTHERLY RIGHT-OF-WAY LINE AND SAID CURVE TO THE RIGHT, THROUGH A CENTRAL ANGLE OF 0°41'51", AN ARC LENGTH OF 124.18 FEET: THENCE SOUTH 47°13'26" WEST, 1057.37 FEET TO SAID NORTHERLY RIGHT-OF-WAY LINE OF BOULDER HIGHWAY; THENCE SOUTH 42°43'49" EAST, DEPARTING SAID SOUTHERLY RIGHT-OF-WAY LINE AND ALONG SAID NORTHERLY RIGHT-OF-WAY LINE, 711.44 FEET TO THE SOUTHERLY SECTIONAL LINE OF THE NORTH HALF (N1/2) OF THE NORTHEAST QUARTER (NE1/4) OF SAID SECTION 18; THENCE SOUTH 89°14'19" WEST, DEPARTING SAID NORTHERLY RIGHT-OF-WAY LINE AND ALONG SAID SOUTHERLY SECTIONAL LINE, 537.99 FEET TO THE SOUTHERLY RIGHT-OF-WAY LINE OF SAID BOULDER HIGHWAY; THENCE NORTH 42°43'49" WEST. DEPARTING SAID SOUTHERLY SECTIONAL LINE AND ALONG SAID SOUTHERLY RIGHT-OF-WAY LINE, 154.83 FEET; THENCE NORTH 47°16'11" EAST, 75.00 FEET; THENCE NORTH 42°43'49" WEST, 307.21 FEET TO THE SOUTHERLY RIGHT-OF-WAY LINE OF LAKE MEAD PARKWAY AND THE BEGINNING OF A NON-TANGENT CURVE CONCAVE SOUTHEASTERLY HAVING A RADIUS OF 153.43 FEET. A RADIAL LINE TO

SHEET 1 OF 3

X:\Survey Southern Nevada\Projects\100070423 + Boulder Hwy - COH ROW\LEGAL DESCRIPTIONS\179-18-599-002 CRC OWNERSHIP_LEGAL 6-LEGAL.docx

SAID BEGINNING BEARS NORTH 13°30'57" WEST: THENCE SOUTHWESTERLY. DEPARTING THE SOUTHERLY RIGHT-OF-WAY LINE OF SAID BOULDER HIGHWAY AND ALONG THE SOUTHERLY RIGHT-OF-WAY LINE OF SAID LAKE MEAD PARKWAY, ALONG SAID CURVE TO THE LEFT, THROUGH A CENTRAL ANGLE OF 29°15'25". AN ARC LENGTH OF 78.35 FEET: THENCE SOUTH 47°13'38" WEST, 435.41 FEET TO THE BEGINNING OF A TANGENT CURVE CONCAVE NORTHWESTERLY HAVING A RADIUS OF 2076.08 FEET: THENCE SOUTHWESTERLY ALONG SAID CURVE TO THE RIGHT, THROUGH A CENTRAL ANGLE OF 2°49'35", AN ARC LENGTH OF 102.41 FEET TO SAID SOUTHERLY SECTIONAL LINE; THENCE SOUTH 89°14'19" WEST, DEPARTING SAID SOUTHERLY RIGHT-OF-WAY LINE AND ALONG SAID SOUTHERLY SECTIONAL LINE, 271.59 FEET TO THE NORTHERLY RIGHT-OF-WAY LINE OF SAID LAKE MEAD PARKWAY AND THE BEGINNING OF A NON-TANGENT CURVE CONCAVE NORTHWESTERLY HAVING A RADIUS OF 1916.08 FEET, A RADIAL LINE TO SAID BEGINNING BEARS SOUTH 33°38'20 EAST; THENCE NORTHEASTERLY, DEPARTING SAID SOUTHERLY SECTIONAL LINE AND ALONG SAID NORTHERLY RIGHT-OF-WAY LINE AND SAID CURVE TO THE LEFT, THROUGH A CENTRAL ANGLE OF 9°08'02". AN ARC LENGTH OF 305.46 FEET: THENCE NORTH 47°13'38" EAST, 435.52 FEET; THENCE NORTH 45°21'52" EAST, 7.84 FEET TO THE BEGINNING OF A NON-TANGENT CURVE CONCAVE NORTHWESTERLY HAVING A RADIUS OF 163.79 FEET, A RADIAL LINE TO SAID BEGINNING BEARS SOUTH 44°27'45" EAST; THENCE NORTHEASTERLY ALONG SAID CURVE TO THE LEFT, THROUGH A CENTRAL ANGLE OF 34°37'16", AN ARC LENGTH OF 98.97 FEET TO THE SOUTHERLY RIGHT-OF-WAY LINE OF SAID BOULDER HIGHWAY, THENCE NORTH 42°43'49" WEST, DEPARTING SAID NORTHERLY RIGHT-OF-WAY LINE AND ALONG SAID SOUTHERLY RIGHT-OF-WAY LINE, 409.33 FEET; THENCE SOUTH 47°16'11" WEST, 99.98 FEET; THENCE NORTH 42°43'49" WEST, 699.43 FEET TO THE NORTHERLY LINE OF THE NORTHEAST QUARTER (NE1/4) OF SAID SECTION 18; THENCE NORTH 89°22'09" EAST. DEPARTING SAID SOUTHERLY RIGHT-OF-WAY LINE AND ALONG SAID NORTHERLY LINE, 539.10 FEET TO THE POINT OF BEGINNING.

CONTAINING 25.98 ACRES (1,131,790 SQUARE FEET), MORE OR LESS.


SHEET 2 OF 3

X:\Survey Southern Nevada\Projects\100070423 - Boulder Hwy - COH ROW\LEGAL DESCRIPTIONS\179-18-599-002 CRC OWNERSHIP_LEGAL 6-LEGAL.docx

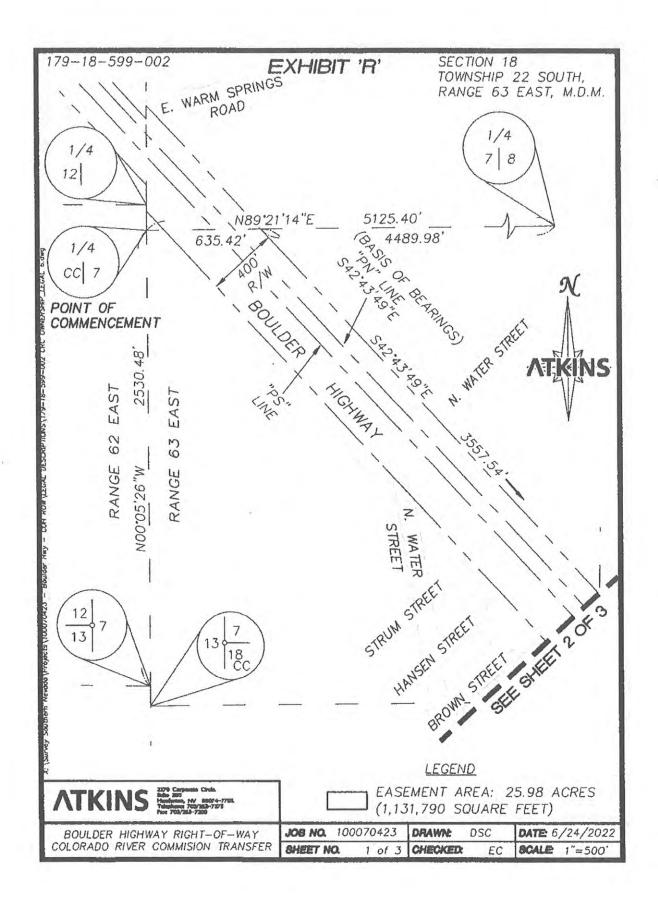
SOUTH 42°43'49" EAST - BEING THE CENTERLINE OF BOULDER HIGHWAY (STATE ROUTE 582) DESIGNATED AS THE "PN" LINE BETWEEN STATIONS "PN" 306+96.44 AP AND "PN" 699+44.43 POT AS SHOWN THEREOF ON NEVADA DEPARTMENT OF TRANSPORTATION (NDOT) PLAN SET LOCAL PROJECT NUMBER (LPN) 798 - SR-582 ALIGNMENT SURVEY.

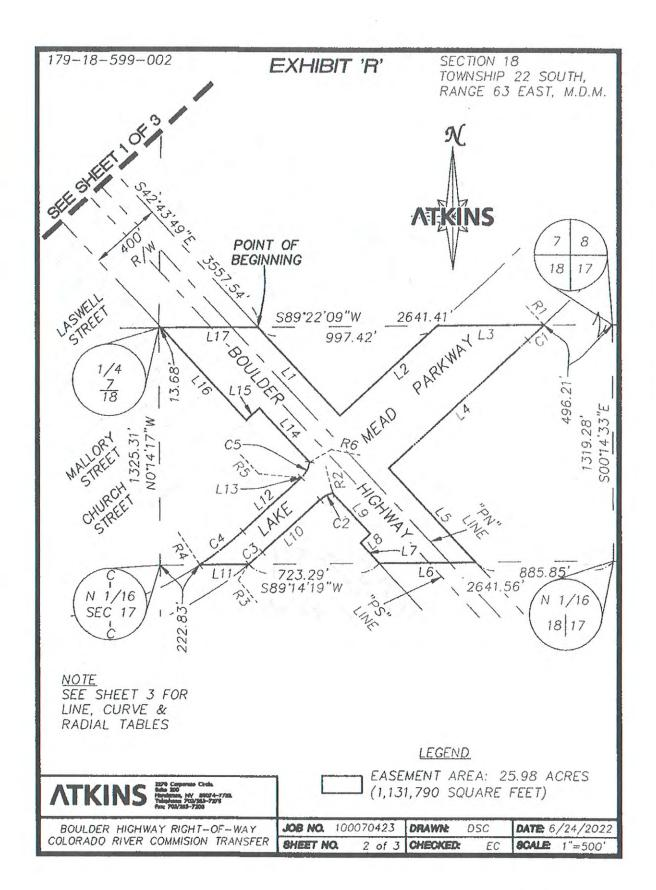
(SEE EXHIBIT 'R' ATTACHED HERETO AND BY THIS REFERENCE MADE A PART HEREOF)

DEREK S. CROWTHER, PLS NEVADA LICENSE NO. 16445 2270 CORPORATE CIRCLE, SUITE 200 HENDERSON, NEVADA 89074 (702) 560-5277



SHEET 3 OF 3 X:\Survey Southern Nevada\Projects\100070423 - Boulder Hwy - COH ROW\LEGAL DESCRIPTIONS\179-18-599-002 CRC OWNERSHIP_LEGAL 6-LEGAL docx





179-18-599-002

EXHIBIT 'R'

SECTION 18 TOWNSHIP 22 SOUTH, RANGE 63 EAST, M.D.M.

CURVE TABLE				
CURVE	RADIUS	DELTA	LENGTH	TANGENT
C1	10200.00'	0'41'51"	124.18'	62.09'
C2	153.43'	29'15'25"	78.35'	40.05'
С3	2076.08'	2*49'35"	102.41'	51.21'
C4	1916.08'	9'08'02"	305.46'	153.05'
C5	163.79'	34'37'16"	98.97'	51.05'

LINE TABLE			
LINE	DIRECTION	LENGTH	
L1	S42'43'49"E	669.29'	
L2	N47'13'26"E	740.08'	
L3	N89°22'09"E	594.99'	
L4	S47'13'26"W	1057.37'	
L5	S42*43'49"E	711.44'	
L6	S89'14'19"W	537.99'	
L7	N42'43'49"W	154.83'	
L8	N47'16'11"E	75.00'	
L9	N42'43'49"W	307.21'	
L10	N47'13'38"E	435.41'	
L11	S89'14'19"W	271.59'	
L12	N47'13'38"E	435.52'	
L13	N45'21'52"E	7.84'	

LINE TABLE			
LINE	DIRECTION	LENGTH	
L14	N42*43'49"W	409.33'	
L15	S47'16'11"W	99.98'	
L16	N42'43'49"W	699.43'	
L17	S89'22'09"W	539.10'	

RADIAL LINE TABLE		
RADIAL LINE	DIRECTION	
R1	S43'28'25"E	
R2	N13*30'57"W	
R3	S39*56'47"E	
R4	S33*38'20"E	
R5	S44'27'45"E	
R6	S79*05'01"E	

	JOB NO. 100070423	DRAWNE DSC	DATE: 6/24/2022
COLORADO RIVER COMMISION TRANSFER	SHEET NO. 3 of 3	CHECKED: EC	SCALE N/A

APN: 179-18-699-005

EXHIBIT 'S'

BOULDER HIGHWAY - COLORADO RIVER COMMISSION TRANSFER

LEGAL DESCRIPTION

A PORTION OF BOULDER HIGHWAY, A PUBLIC RIGHT-OF-WAY, LYING WITHIN SECTION 18, TOWNSHIP 22 SOUTH, RANGE 63 EAST, M.D.M. CITY OF HENDERSON, CLARK COUNTY, NEVADA, MORE PARTICULARLY DESCRIBED AS FOLLOWS:

COMMENCING AT THE NORTHWEST CORNER OF THE SOUTHWEST QUARTER (SW 1/4) OF SECTION 7, TOWNSHIP 22 SOUTH, RANGE 63 EAST, M.D.M., THENCE NORTH 89°21'14" EAST, ALONG THE NORTHERLY LINE THEREOF, 635.42 FEET TO THE NORTHERLY RIGHT-OF-WAY LINE OF SAID BOULDER HIGHWAY: THENCE SOUTH 42°43'49" EAST, DEPARTING SAID NORTHERLY LINE AND ALONG SAID NORTHERLY RIGHT-OF-WAY LINE, 5338.27 FEET TO THE NORTHERLY LINE OF THE SOUTH HALF (S1/2) OF THE NORTHEAST QUARTER (NE 1/4) OF SAID SECTION 18 AND THE POINT OF BEGINNING; THENCE SOUTH 42°43'49" EAST, DEPARTING SAID NORTHERLY LINE AND CONTINUING ALONG SAID NORTHERLY RIGHT-OF-WAY LINE, 1311.48 FEET TO THE EASTERLY LINE OF THE NORTHEAST QUARTER (NE 1/4) OF SAID SECTION 18; THENCE SOUTH 0°14'33" EAST, DEPARTING SAID NORTHERLY RIGHT-OF-WAY LINE AND ALONG SAID EASTERLY LINE, 344,14 FEET TO THE SOUTHEAST CORNER OF THE NORTHEAST QUARTER (NE 1/4) OF SAID SECTION 18; THENCE SOUTH 89°20'16" WEST, DEPARTING SAID EASTERLY LINE AND ALONG THE SOUTHERLY LINE THEREOF, 225.71 FEET TO THE SOUTHERLY RIGHT-OF-WAY LINE OF SAID BOULDER HIGHWAY; THENCE NORTH 42°43'49" WEST, DEPARTING SAID SOUTHERLY LINE AND ALONG SAID SOUTHERLY RIGHT-OF-WAY LINE, 1773.80 FEET TO THE NORTHERLY LINE OF THE SOUTH HALF (S1/2) OF THE NORTHEAST QUARTER (NE1/4) OF SAID SECTION 18. THENCE NORTH 89°14'19" EAST, DEPARTING SAID SOUTHERLY RIGHT-OF-WAY LINE AND ALONG SAID NORTHERLY LINE, 537.99 FEET TO THE POINT OF BEGINNING.

CONTAINING 15.06 ACRES (655,892 SQUARE FEET), MORE OR LESS.


SHEET 1 OF 2

X:\Survey Southern Nevada\Projects\100070423 - Boulder Hwy - COH ROW\LEGAL DESCRIPTIONS\179-18-699-005 CRC OWNERSHIP_LEGAL 7-LEGAL docx

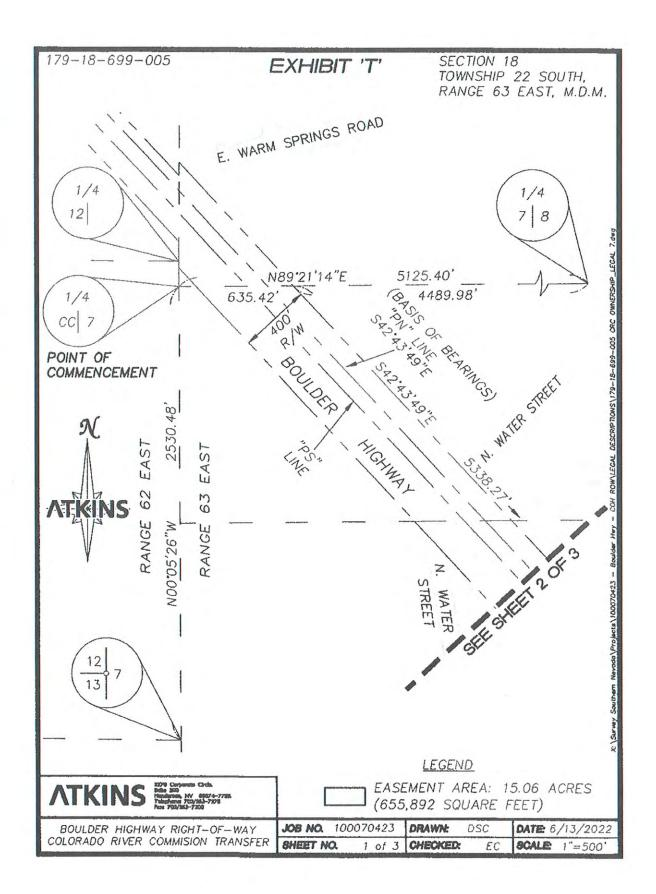
SOUTH 42°43'49" EAST - BEING THE CENTERLINE OF BOULDER HIGHWAY (STATE ROUTE 582) DESIGNATED AS THE "PN" LINE BETWEEN STATIONS "PN" 306+96.44 AP AND "PN" 699+44.43 POT AS SHOWN THEREOF ON NEVADA DEPARTMENT OF TRANSPORTATION (NDOT) PLAN SET LOCAL PROJECT NUMBER (LPN) 798 - SR-582 ALIGNMENT SURVEY.

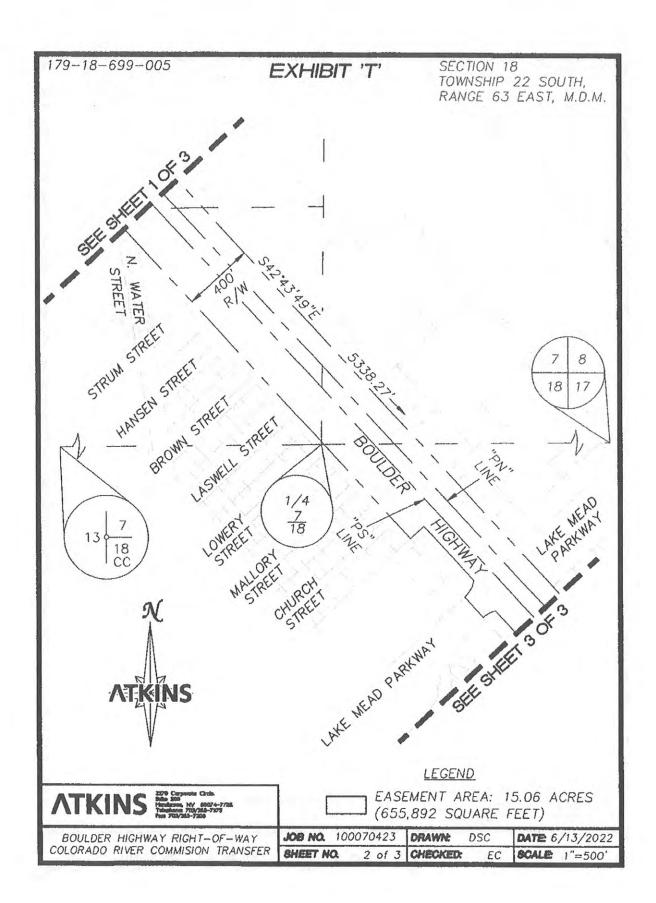
(SEE EXHIBIT 'T' ATTACHED HERETO AND BY THIS REFERENCE MADE A PART HEREOF)

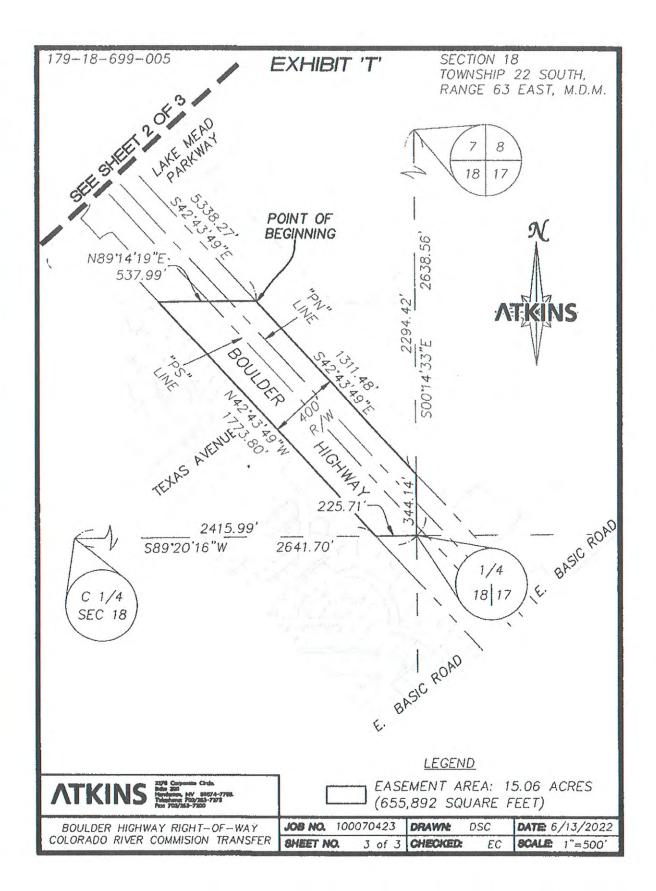
DEREK S. CROWTHER, PLS NEVADA LICENSE NO. 16445 2270 CORPORATE CIRCLE, SUITE 200 HENDERSON, NEVADA 89074 (702) 560-5277



SHEET 2 OF 2 X:\Survey Southern Nevada\Projects\100070423 - Boulder Hwy - COH ROW\LEGAL DESCRIPTIONS\179-18-699-005 CRC OWNERSHIP_LEGAL 7-LEGAL docx







APN: 179-18-799-002

EXHIBIT 'U' BOULDER HIGHWAY – COLORADO RIVER COMMISSION TRANSFER

LEGAL DESCRIPTION

A PORTION OF BOULDER HIGHWAY, A PUBLIC RIGHT-OF-WAY, LYING WITHIN SECTION 18, TOWNSHIP 22 SOUTH, RANGE 63 EAST, M.D.M. CITY OF HENDERSON, CLARK COUNTY, NEVADA, MORE PARTICULARLY DESCRIBED AS FOLLOWS:

COMMENCING AT THE NORTHWEST CORNER OF THE SOUTHWEST OUARTER (SW 1/4) OF SECTION 7, TOWNSHIP 22 SOUTH, RANGE 63 EAST, M.D.M.; THENCE NORTH 89°21'14" EAST, ALONG THE NORTHERLY LINE THEREOF, 635.42 FEET TO THE NORTHERLY RIGHT-OF-WAY LINE OF SAID BOULDER HIGHWAY; THENCE SOUTH 42°43'49" EAST, DEPARTING SAID NORTHERLY LINE AND ALONG SAID NORTHERLY RIGHT-OF-WAY LINE, 6649.75 FEET TO THE EASTERLY LINE OF THE NORTHEAST QUARTER (NE1/4) OF SAID SECTION 18; THENCE SOUTH 0°14'33" EAST, DEPARTING SAID NORTHERLY RIGHT-OF-WAY LINE AND ALONG SAID EASTERLY LINE, 344.14 FEET TO THE SOUTHEAST CORNER OF THE NORTHEAST OUARTER (NE1/4) OF SAID SECTION 18 AND THE POINT OF BEGINNING; THENCE SOUTH 0°15'03" EAST, ALONG THE EASTERLY LINE OF THE SOUTHEAST QUARTER (SE 1/4) OF SAID SECTION 18, A DISTANCE OF 248.11 FEET TO THE SOUTHERLY RIGHT-OF-WAY LINE OF SAID BOULDER HIGHWAY; THENCE NORTH 42°43'49" WEST, DEPARTING SAID EASTERLY LINE AND ALONG SAID SOUTHERLY RIGHT-OF-WAY LINE, 334.22 FEET TO THE NORTHERLY LINE OF THE SOUTHEAST QUARTER (SE1/4) OF SAID SECTION 18; THENCE NORTH 89°20'16" EAST, ALONG SAID NORTHERLY LINE, 225.71 FEET TO THE POINT OF BEGINNING.

CONTAINING 0.64 ACRES (28,000 SQUARE FEET), MORE OR LESS.

X:\Survey Southern Nevada\Projects\100070423 - Boulder Hwy - COH ROW\LEGAL DESCRIPTIONS\179-18-799-002 CRC OWNERSHIP_LEGAL 9-LEGAL.docx

SHEET 1 OF 2

SOUTH 42°43'49" EAST - BEING THE CENTERLINE OF BOULDER HIGHWAY (STATE ROUTE 582) DESIGNATED AS THE "PN" LINE BETWEEN STATIONS "PN" 306+96.44 AP AND "PN" 699+44.43 POT AS SHOWN THEREOF ON NEVADA DEPARTMENT OF TRANSPORTATION (NDOT) PLAN SET LOCAL PROJECT NUMBER (LPN) 798 - SR-582 ALIGNMENT SURVEY.

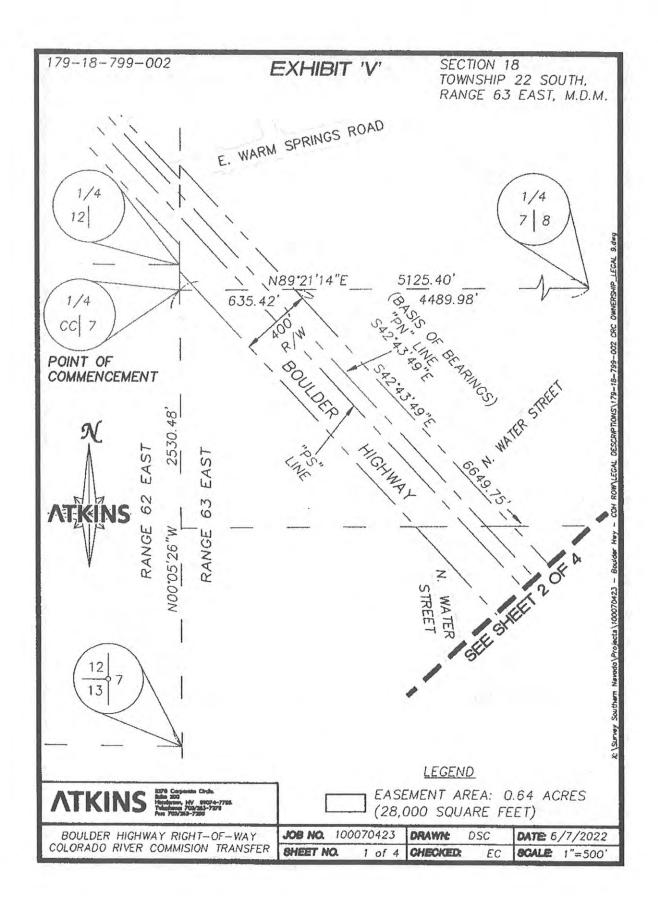
(SEE EXHIBIT 'V' ATTACHED HERETO AND BY THIS REFERENCE MADE A PART HEREOF)

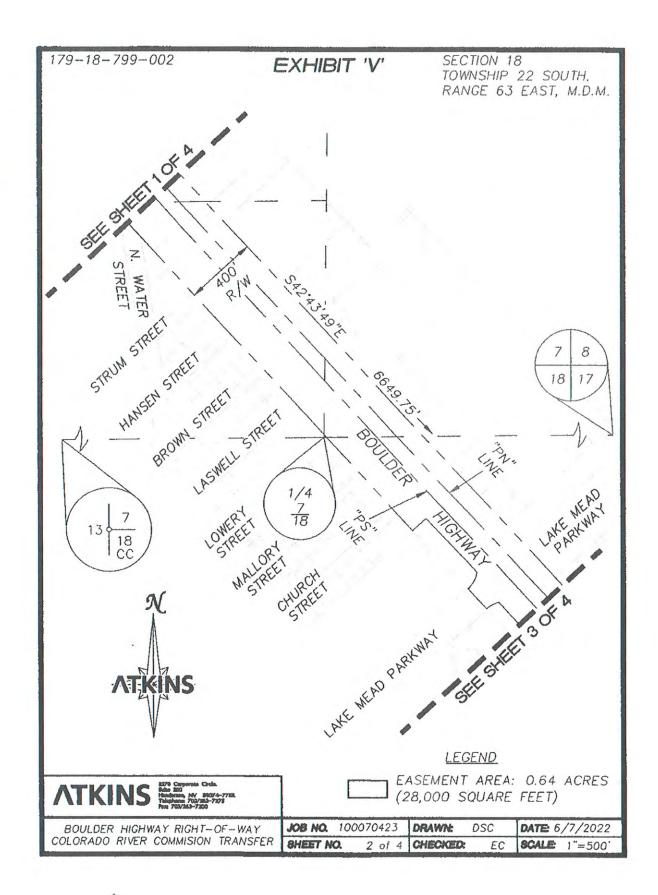
DEREK S. CROWTHER, PLS NEVADA LICENSE NO. 16445 2270 CORPORATE CIRCLE, SUITE 200 HENDERSON, NEVADA 89074 (702) 560-5277

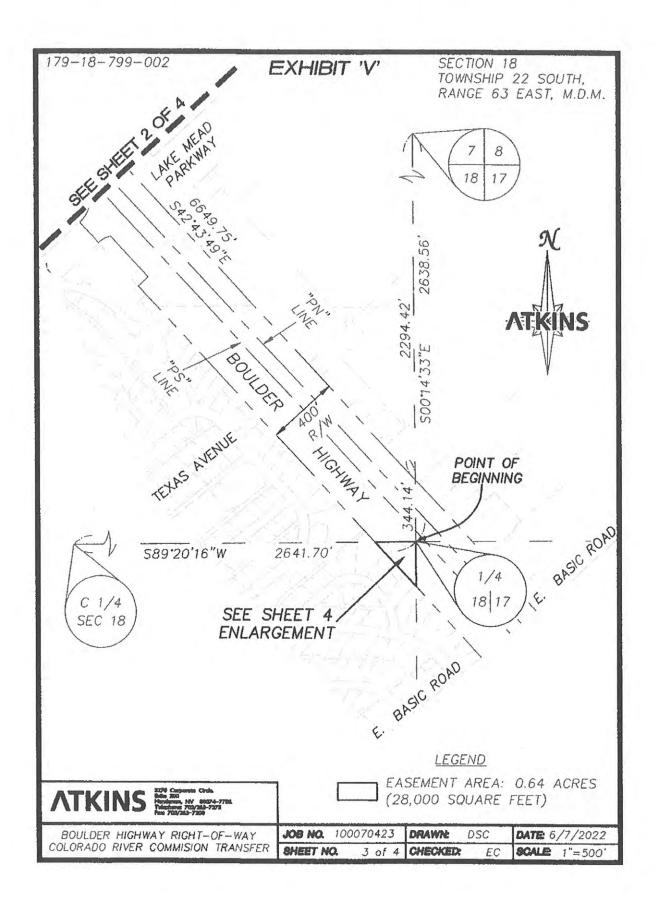


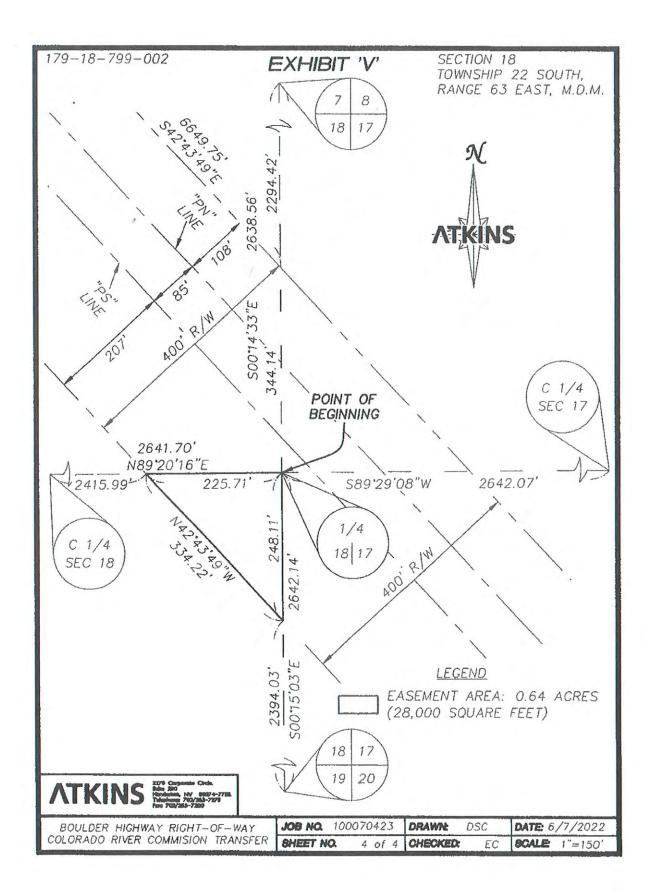
SHEET 2 OF 2

X:\Survey Southern Nevada\Projects\100070423 - Boulder Hwy - COH ROW\LEGAL DESCRIPTIONS\179-18-799-002 CRC OWNERSHIP_LEGAL 9-LEGAL.docx









APN: 179-20-199-001

EXHIBIT 'W'

BOULDER HIGHWAY - COLORADO RIVER COMMISSION TRANSFER

LEGAL DESCRIPTION

A PORTION OF BOULDER HIGHWAY, A PUBLIC RIGHT-OF-WAY, LYING WITHIN SECTION 20, TOWNSHIP 22 SOUTH, RANGE 63 EAST, M.D.M., CITY OF HENDERSON, CLARK COUNTY, NEVADA, MORE PARTICULARLY DESCRIBED AS FOLLOWS:

COMMENCING AT THE NORTHWEST CORNER OF THE SOUTHWEST QUARTER (SW 1/4) OF SECTION 7, TOWNSHIP 22 SOUTH, RANGE 63 EAST, M.D.M.; THENCE NORTH 89°21'14" EAST, ALONG THE NORTHERLY LINE THEREOF, 635,42 FEET TO THE NORTHERLY RIGHT-OF-WAY LINE OF SAID BOULDER HIGHWAY; THENCE SOUTH 42°43'49" EAST, DEPARTING SAID NORTHERLY LINE AND ALONG SAID NORTHERLY RIGHT-OF-WAY LINE, 10562.09 FEET TO THE EASTERLY LINE OF THE SOUTHWEST QUARTER (SW1/4) OF SECTION 17, TOWNSHIP 22 SOUTH, RANGE 63 EAST, M.D.M.; THENCE SOUTH 0°15'06" EAST, DEPARTING SAID NORTHERLY RIGHT-OF-WAY LINE AND ALONG SAID EASTERLY LINE, 87.68 FEET TO THE NORTHEAST CORNER OF THE NORTHWEST QUARTER (NW1/4) OF SAID SECTION 20 AND THE POINT OF BEGINNING; THENCE SOUTH 0°12'11" EAST, ALONG THE EASTERLY LINE OF SAID NORTHWEST QUARTER (NW1/4) OF SECTION 20, A DISTANCE OF 504.17 FEET TO THE SOUTHERLY RIGHT-OF-WAY LINE OF SAID BOULDER HIGHWAY; THENCE NORTH 42°43'49" WEST, DEPARTING SAID EASTERLY LINE AND ALONG SAID SOUTHERLY RIGHT-OF-WAY LINE, 680.50 FEET TO THE NORTHERLY LINE OF SAID NORTHWEST QUARTER (NW1/4) OF SECTION 20; THENCE NORTH 89°27'48" EAST, DEPARTING SAID SOUTHERLY RIGHT-OF-WAY LINE AND ALONG SAID NORTHERLY LINE, 459.98 FEET TO THE POINT OF BEGINNING.

CONTAINING 2.66 ACRES (115,953 SQUARE FEET), MORE OR LESS.

SHEET 1 OF 2

X:\Survey Southern Nevada\Projects\100070423 · Boulder Hwy · COH ROW\LEGAL DESCRIPTIONS\179-20-199-001 CRC OWNERSHIP_LEGAL 12-LEGAL docx

SOUTH 42°43'49" EAST - BEING THE CENTERLINE OF BOULDER HIGHWAY (STATE ROUTE 582) DESIGNATED AS THE "PN" LINE BETWEEN STATIONS "PN" 306+96.44 AP AND "PN" 699+44.43 POT AS SHOWN THEREOF ON NEVADA DEPARTMENT OF TRANSPORTATION (NDOT) PLAN SET LOCAL PROJECT NUMBER (LPN) 798 - SR-582 ALIGNMENT SURVEY.

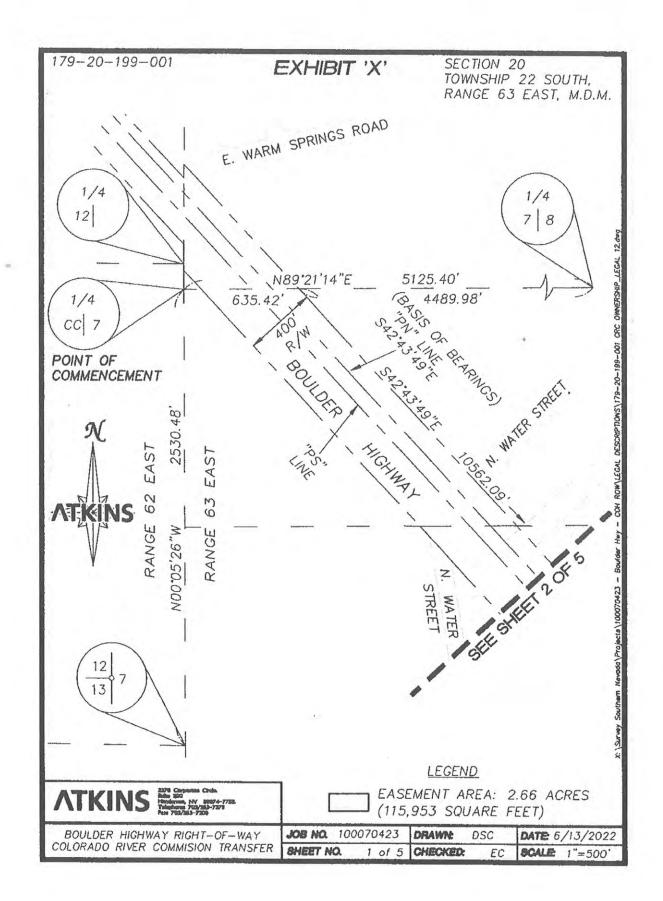
(SEE EXHIBIT 'X' ATTACHED HERETO AND BY THIS REFERENCE MADE A PART HEREOF)

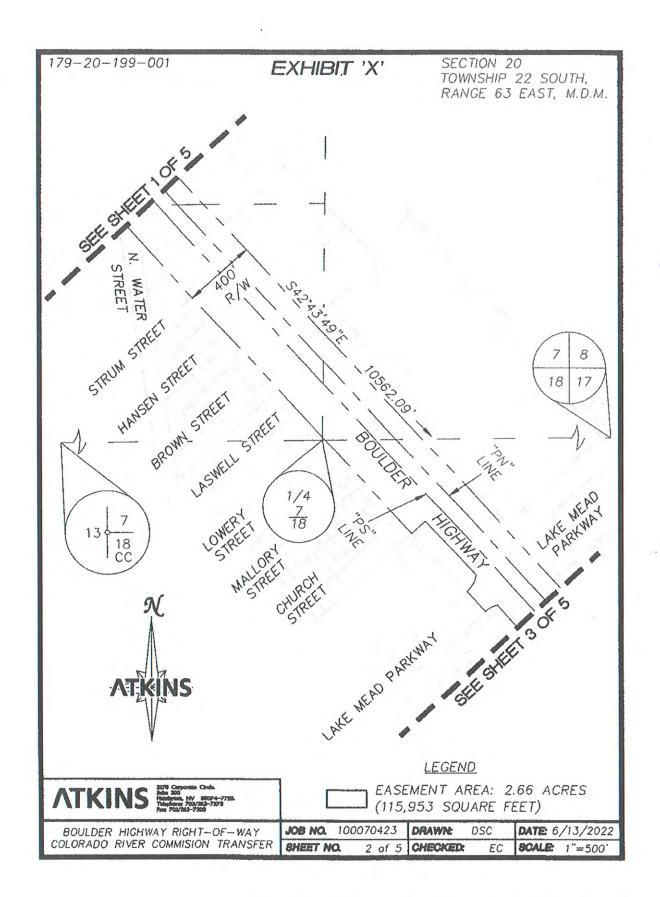
DEREK S. CROWTHER, PLS NEVADA LICENSE NO. 16445 2270 CORPORATE CIRCLE, SUITE 200 HENDERSON, NEVADA 89074 (702) 560-5277

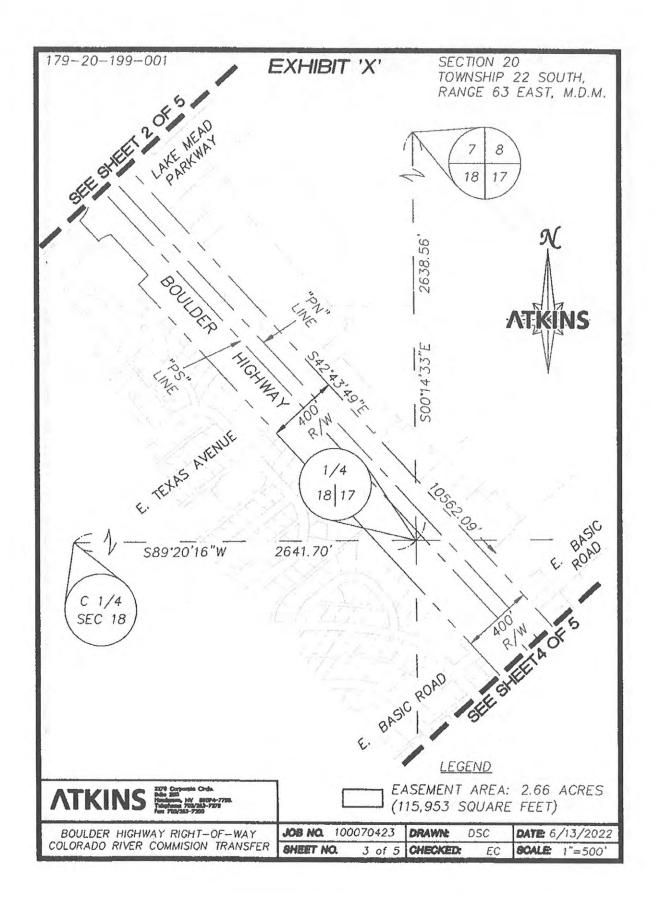


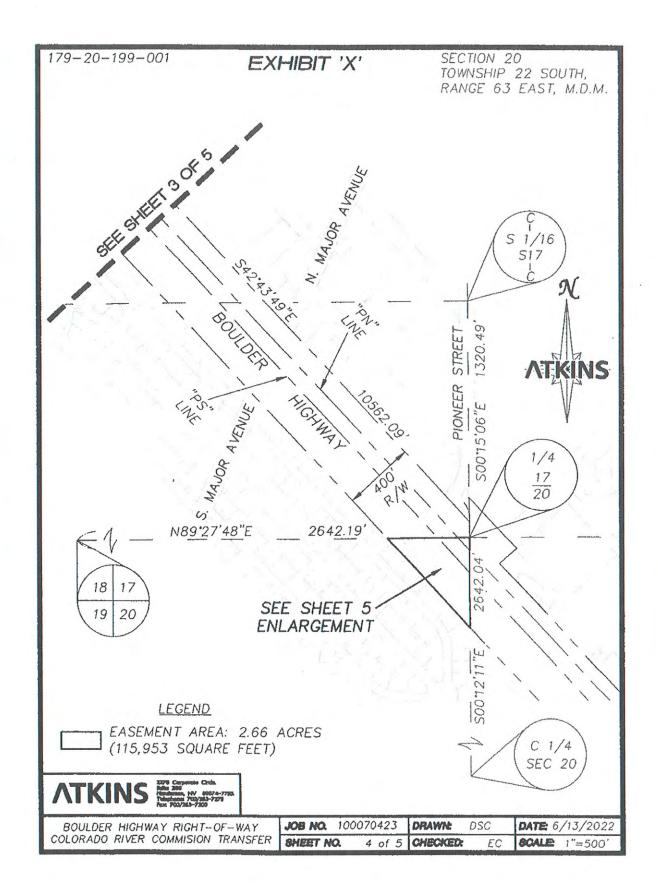
SHEET 2 OF 2

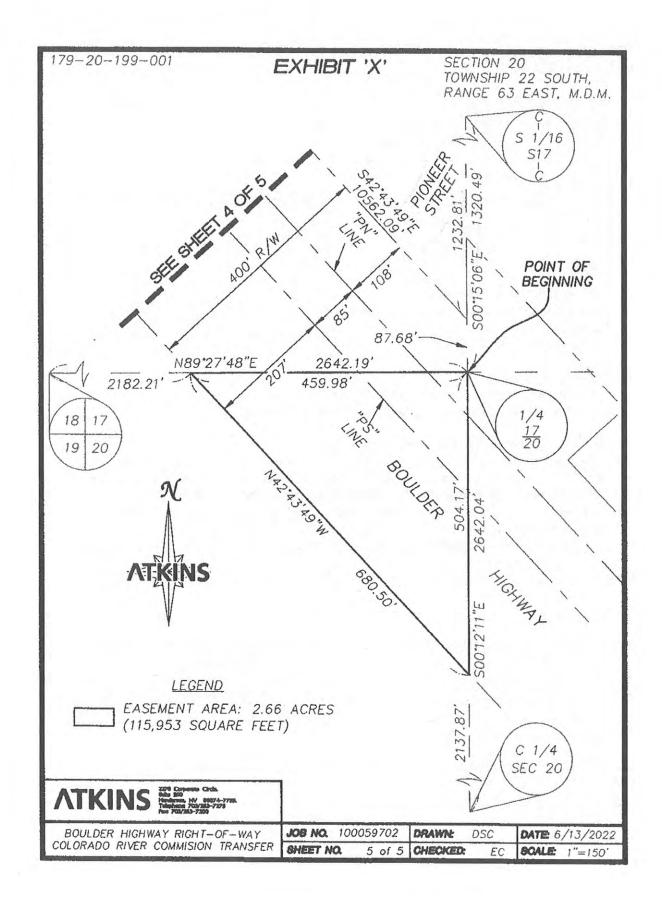
X:\Survey Southern Nevada\Projects\100070423 · Boulder Hwy - COH ROW\LEGAL DESCRIPTIONS\179-20-199-001 CRC OWNERSHIP_LEGAL 12·LEGAL.docx











STATE OF NEVADA DECLARATION OF VALUE

.

1. Assessor Parcel Number(s)			
a. See attached List			
b. 179-07-299-001			
C.			
d.			
2. Type of Property:			
a. Vacant Land b. Single Fam. Res.	FOR RECORDERS OPTIONAL USE ONLY		
c. Condo/Twnhse d. 2-4 Plex	BookPage:		
e. Apt. Bldg f. Comm'l/Ind'l	Date of Recording:		
g. Agricultural h. Mobile Home	Notes:		
Other	Hotes.		
3.a. Total Value/Sales Price of Property	0.2		
b. Deed in Lieu of Foreclosure Only (value of property	\$ <u>0</u>		
c. Transfer Tax Value:			
	\$ <u>0</u>		
d. Real Property Transfer Tax Due	\$ <u>0</u>		
a. Transfer Tax Exemption per NRS 375.090, Seb. Explain Reason for Exemption: Transfer to a			
5. Partial Interest: Percentage being transferred: The undersigned declares and acknowledges, under p and NRS 375.110, that the information provided is c and can be supported by documentation if called upo Furthermore, the parties agree that disallowance of an additional tax due, may result in a penalty of 10% of to NRS 375.030 the Buyer and Seller shall be jointly	orrect to the best of their information and belief, on to substantiate the information provided herein. ny claimed exemption, or other determination of the tax due plus interest at 1% per month. Pursuant		
to the stand and stand of the shart of jointy	and soverany more for any additional amount owed.		
Signature	Capacity: Senior Real Property Analyst		
Signature	Capacity:		
SELLED (CDANTOR) INFORMATION	DIVED (OD ANTEE) INFORMATION		
SELLER (GRANTOR) INFORMATION	BUYER (GRANTEE) INFORMATION		
(REQUIRED)	(REQUIRED)		
Print Name: Basic Management Inc	Print Name: City of Henderson		
Address: 875 W Warm Springs Rd	Address: 240 S. Water Street		
City: Henderson	City: Henderson		
State: NV Zip: 89011	State: NV Zip: 89015		
COMPANY/PERSON REQUESTING RECORD	ING (Required if not seller or buyer)		
Print Name: City of Henderson	Escrow #		
Address: 240 S. Water Street			
City: Henderson	State:NV Zip: 89015		

AS A PUBLIC RECORD THIS FORM MAY BE RECORDED/MICROFILMED

APN LIST

179-07-299-001 179-07-399-001 179-07-499-004 179-07-499-005 179-07-899-004 179-17-299-007 179-17-399-001 179-17-499-006 179-18-599-002 179-18-799-002 179-20-199-001



Clark County, NV Transaction #: 6267032 Receipt #: 5497980 Cashier Date: 02/06/2024 01:35:42 PM

Print Date: 02/06/2024 01:36:05 PM

DEBBIE CONWAY Clark County Recorder (702) 455-4336

(SCHIABLE)

Customer Information	Transaction Information	Payment Summary	
HENDERSON CITY (/065) PO BOX 95050 MS 131 HENDERSON, NV 89009-5050	Received: FRONT COUNTER Returned: FRONT COUNTER Type: Recording Track #: Bin #:	Total Fees: Total Payments:	\$0.00 \$0.00

1 Payments NOCHARGE

1 Recorded Items

DEED

Instrument #: 202402060001499 Date: 02/06/2024 01:21:33 PM